2 A Review of 2000 Years of Paleoclimatic Evidence in the Mediterranean

Jürg Luterbacher^a, Ricardo García-Herrera^b, Sena Akcer-On^{c,d}, Rob Allan^e, Maria-Carmen Alvarez-Castro^f, Gerardo Benito^g, Jonathan Booth^h, Ulf Büntgenⁱ, Namik Cagatay^{c,d}, Daniele Colombaroli^j, Basil Davis^k, Jan Esper^l, Thomas Felis^m, Dominik Fleitmannⁿ, David Frankⁱ, David Gallego^f, Elena Garcia-Bustamante^a, Ruediger Glaser^o, Fidel J. Gonzalez-Rouco^b, Hugues Goosse^q, Thorsten Kiefer^r, Mark G. Macklin^h, Sturt W. Manning^s, Paolo Montagna^t, Louise Newman^{r,*}, Mitchell J. Power^u, Volker Rath^p, Pedro Ribera^f, Dirk Riemann^o, Neil Roberts^v, Marie-Alexandrine Sicre^w, Sergio Silenzi^x, Willy Tinner^j, P. Chronis Tzedakis^y, Blas Valero-Garcés^z, Gerard van der Schrier^{aa}, Boris Vannière^{ab}, Steffen Voqt^o, Heinz Wanner^{ac}, Johannes P. Werner^a, Gail Willett^e, Megan H. Williams^{ad}, Elena Xoplaki^a, Christos S. Zerefos^{ae}, Eduardo Zorita^{af}

^aDepartment of Geography, Climatology, Climate Dynamics and Climate Change, Justus Liebig University, Giessen, Germany, ^bDpto. Astrofisica y CC. de la Atmosfera / Instituto de Geociencias (UCM-CSIC), ^cITU Eastern Mediterranean Centre for Oceanography and Limnology (EMCOL) and Eurasia Institute of Earth Sciences, Istanbul, Turkey, ^dITU Eastern Mediterranean Centre for Oceanography and Limnology (EMCOL), Faculty of Mines, Istanbul, Turkey, ^eMet Office Hadley Centre, Exeter, UK, ^fDepartamento de Sistemas Físicos, Químicos y Naturales, Universidad Pablo de Olavide, Seville, Spain, ^gMuseo Nacional de Ciencias Naturales-CSIC, Serrano 115bis, Madrid, ^hCentre for Catchment and Coastal Research and the River Basin Dynamics and Hydrology Research Group, Institute of Geography and Earth Sciences, University of Wales, Aberystwyth, UK, ⁱSwiss Federal Research

Institute WSL, Birmensdorf, Switzerland and Oeschger Centre for Climate Change Research (OCCR), University of Bern, Bern, Switzerland, ^jInstitute of Plant Sciences and Oeschger Centre for Climate Change Research (OCCR), University of Bern, Bern, Switzerland, ^kARVE Group, School of Architecture, Civil and Environmental Engineering, Station 2 Ecole Polytechnique Fédérale de Lausanne, Lausanne, Switzerland, ^IDepartment of Geography, University of Mainz, Mainz, Germany, MARUM - Center for Marine Environmental Sciences, University of Bremen, Bremen, Germany, "Institute of Geological Sciences and Oeschger Centre for Climate Change Research, University of Bern, Bern, Switzerland, Department of Geography, University of Freiburg, Freiburg, Germany, PDpto. Astrofisica y CC. de la Atmosfera (UCM), qLemaitre Center for Earth and Climate Research, Earth and Life Institute, Université Catholique de Louvain, Belgium, 'PAGES International Project Office, Bern, Switzerland, Malcolm and Carolyn Wiener Laboratory for Aegean and Near Eastern Dendrochronology, Cornell Tree Ring Laboratory, Cornell University, Ithaca, NY, tLamont-Doherty Earth Observatory, Columbia University, Palisades, NY and Laboratoire des Sciences du Climat et de l'Environnement, Avenue de la Terrasse, Gif-sur-Yvette, France, "Utah Museum of Natural History, Department of Geography, University of Utah, Salt Lake City, Utah, 'School of Geography, Earth and Environmental Sciences, University of Plymouth, Plymouth, UK, WLaboratoire des Sciences du Climat et de l'Environnement (LSCE), IPSL-CNRS, Domaine du CNRS, Gif-sur-Yvette Cedex, France, *Climate and Coastal Research Unit, ISPRA-Institute for Environmental Protection and Research, Rome, Italy and Earth Science Department, University of Rome, La Sapienza, Italy, ^yDepartment of Geography, University College London, London, UK, ^zPyrenean Institute of Ecology (CSIC), Zaragoza, Spain, aaRoyal Netherlands Meteorological Institute (KNMI), De Bilt, The Netherlands, abCNRS, UMR Chrono-Environnement, UFC, Besançon, France, acOeschger Centre for Climate Change, University of Bern, Bern, Switzerland, ad Department of History, San Francisco State University, San Francisco, California, aeBiomedical Research Foundation, Academy of Athens, N.E.O., Athens, Greece, af Helmholtz-Zentrum Geesthacht, Geesthacht, Germany

*now at SOOS International Project Office, Hobart, Australia

2.1 Introduction

Currently, there are several multiproxy reconstructions of global or hemispheric temperature covering the last 1000 to 2000 years (see Jones et al., 2009 for a review; Mann et al., 2008, 2009; Ljungqvist et al., 2012). Although based on the same few data sets (mainly tree rings), many of these synthetic reconstruction studies differ from one other by applying different statistical methods; by resolving annual means, summer, or growing season conditions; or by referring either to the full hemisphere

or parts of it or to land areas only. Present and future paleoclimate research will focus more on regional climatic and environmental responses to global or hemispherical changes and on changes specific to the past hydrological cycle (PAGES, 2009). The US National Research Council (2006) has already called for regional reconstructions for a range of relevant climatic variables, including temperature and precipitation. Regional climatic and environmental fluctuations affect societies and form the basis for efficient adaptation measures. Regional climate is the result of the interaction of large-scale dynamics with orography and physical properties at the regional and local scales. A perspective on the mechanisms operating at hemispherical and large scales, and their linkages to regional and local climates including extremes, remains highly relevant. But only information on past climate dynamics at regional scales allows us to characterize local amplitudes and rates of change. Despite significant progress over the last two decades, we still do not sufficiently understand the detailed interactions between regional climate forcings, internal variability, system feedbacks, and the responses of surface climate, land cover, and bioand hydrosphere that determine local climate variation (PAGES, 2009).

New analytical techniques have increased the array of proxies and archives that can be used for paleoscientific studies (e.g., corals; tree rings; ice cores; speleothems; marine, lake, and other sediments; soils and landforms; and documentary data), forming a steadily growing base for data synopsis and data-model comparisons (Jones et al., 2009, and references therein). Combining evidence from the different archives with evidence of past human activity obtained from historical, archaeological, and paleoecological records can advance our understanding of climatic sensitivity, environmental response, ecological processes, and human impact on smaller spatial scales (for recent examples applied to the Roman world, see McCormick et al., 2012). An overarching theme is the synthesis and integration of diverse observations, combined with models and process understanding, to advance climate prediction. Advances in modeling techniques, such as atmosphere-ocean-biosphere coupling, high spatial resolution, transient runs, and representation of climate modes, have made it more productive to exploit those regional proxy data sets that are well dated, of high resolution, and carefully calibrated. Producing long time series of key climate variables, analyzing these time series for information on climate variability and trends, and characterizing the natural background state of the climate system are also very relevant for the purposes of detection and attribution of past and present climate change.

The Mediterranean region offers an unusually rich combination of long, high-quality instrumental time series, natural archives, and documentary information across time and space, making possible sufficiently sensitive reconstructions of climate in past centuries to shed light on both changes in climate extremes and socioeconomic impacts prior to the instrumental period. Luterbacher et al. (2006) used an in-depth review of early instrumental data and high-temporal-resolution proxies to support statistically based multiproxy field reconstructions of winter temperature and precipitation covering the last 500 years. This chapter begins the project of extending this work much further back in time, through an overview of existing paleo information from the Mediterranean covering the last 2000 years (2k hereinafter). This is a first contribution to the regional PAGES 2k initiative (Newman et al., 2009), whose goal is to produce new

quantitative reconstructions of the climate of the last 2k years for different regions of the world, including the Euro-Mediterranean region, using sophisticated new statistical methods to combine different proxy archives (see Section 2.15). The use of a 2k-year framework has important implications for the focus of this chapter. Though documentary records from the Mediterranean area are widespread, they do not cover this longer interval with the same intensity or spatial coverage (for comparison, see a review covering the last approximately 500 years in the Mediterranean from the outcome of the EU Project MILLENNIUM (Camuffo et al., 2010b)). However, there are some exceptions (see Luterbacher et al., 2006). Vogt et al. (2011), for example, make innovative use of Arabic sources to reconstruct past climate in the Middle East, as far back as AD 800. Ellenblum (2012) recently reports on the calamitous nature of the climatic events that hit the eastern Mediterranean between 950 and 1072 AD. He reviews the current theories that deal with historical "collapses," and represents the potential contribution of this specific climatic disaster. Further, White (2011) reports in detail about The Climate of Rebellion in the Early Modern Ottoman Empire. Yavuz et al. (2007) have used historical data to reconstruct freezing events in the Black Sea and Bosporus area over the last 2k years. There is also enormous potential in the wealth of textual evidence available, as one moves back in time from the Byzantine to the Late Roman, Roman, and Greco-Roman periods, for several areas of the Mediterranean. Such testimonies range from direct observations of climatic or environmental phenomena to the indirect testimony of records of events such as famine and plague—especially suggestive when they are not entirely local (Neumann 1985; Garnsey, 1988; Sallares, 1991; Stathakopoulos, 2000, 2004; Teleles, 2004; Little, 2006; McCormick et al., 2012). Some of these data have been exploited to reconstruct climatic episodes of political and cultural significance (McCormick et al., 2007; McCormick et al., 2012), to the extent that grand, if as yet quite speculative, claims have been made as to causal links between climate "deterioration" and the fall of the Roman empire (Büntgen et al., 2011). A key new resource for the Roman and Medieval period is provided by the Digital Atlas of Roman and Medieval Civililizations, (eds.), M. McCormick, G. Huang, K. Gibson, et al. at http://darmc.harvard.edu.

As we move back in time, nevertheless, the range and quality of documentary sources deteriorates, making natural proxies all the more relevant. Yet, few, if any, natural proxies provide sufficiently high resolution (i.e., annual or seasonal resolution) while covering the whole period. Therefore, the analysis of the climate during the last 2k years must rely on a combination of data from disparate proxy archives, including both high- and low-resolution proxies. Finne et al. (2011) recently published a review on paleoclimate data and reconstructions from the eastern Mediterranean with a focus on the last 6000 years.

With this framework in mind, this chapter presents a systematic review of a range of natural proxies, already considered less exhaustively in Luterbacher et al. (2006). The chapter is divided into several sections. First, we reconsider long instrumental data series, as they are crucial for calibration with proxy information. Then, we provide a quantitative review of the availability of ships' logbooks in the Mediterranean and suggest how this source can be used to produce new circulation indices.

The next sections review the primary terrestrial and marine proxies: tree rings; speleothems; lake, river, and marine sediments; boreholes; and pollen records.

Given the nature of the proxies, regional-scale variations in the hydrological cycle receive considerable emphasis. Furthermore, in the Mediterranean, as in similar regions, water availability has frequently been a crucial constraint on both societies and ecosystems. Especially important in this context is the identification of historical extreme events—including the onset, intensity, duration, and frequency of droughts and floods—that severely stressed human or natural systems. We report on the variability of those extremes, the identification of the space and timescales that are resolved in the different Mediterranean paleo records, and the associated uncertainties. Based on this review of diverse proxies, we establish a common framework for a comparison of paleo and modern estimates of mean and extreme climate, with resolution sufficient to include even relatively rapid shifts. We place special emphasis on dating issues; distinguishing climatic and nonclimatic influences; seasonality effects in proxy records (where appropriate); and specific aspects of these proxies that contribute to reconstruction uncertainties.

Over more than 2k years, humans in the Mediterranean strongly influenced the environment, to such an extent that their impact may obscure the climatic signal, especially with regard to forest, vegetation, and the fire regime (Colombaroli et al., 2007; Carrion et al., 2010a,b). Land use is both a significant parameter affecting regional climate in the Mediterranean and a key indicator of changing environments and landscapes. A multiproxy approach may make it possible to assess critically the complex interrelationship of climate forcing and land-use response. Rich measures of land cover are crucial: only via multiproxy studies can we expect to disentangle complex relationships between climate, land use, fire, forest cover, and other vegetation dynamics. Thus, we also provide examples of the use of multiple proxies to reconstruct past climate behavior—for example, vegetation dynamics, including land use and fire and sea-level variations covering the last 2k years.

The last two sections highlight how paleo models can be used to evaluate paleoclimate reconstructions in the Mediterranean, by narrowing the range of plausible climatesensitivity estimates, and show how models can be used to assimilate multiple proxies.

Each section ends with a short summary and an assessment of potential and future challenges associated with the relevant archives, so as to allow them to contribute optimally to our understanding of past Mediterranean climate variations. The chapter as a whole is complemented by that of Abrantes et al. (in this book), dealing with Mediterranean paleoclimatic evidence covering the past hundreds thousands of years.

2.2 Long Instrumental Data Series from the Mediterranean

The Mediterranean region provides a uniquely rich body of long instrumental climate data sets, going back as far as 350 years. The history of modern meteorology begins in Italy, where Galileo claimed to have invented the first thermometer, at Padua in 1592. In the next generation, his students were involved in the first concerted effort to develop meteorological instrumentation and gather detailed weather data, under the patronage of Ferdinand II, Grand Duke of Tuscany (1610–1670),

and his brother, Cardinal Leopold de' Medici, Governor of Siena (1617-1675). With their sponsorship, key meteorological instruments (the thermometer, rain gauge, perhaps the barometer, and some hygrometers) were invented or improved and the first network of meteorological stations created. Ferdinand II founded the Rete Medicea ("Medici Network," active 1654-1670) and the first academy of sciences, the Accademia del Cimento (1657-1667), which incorporated the Rete Medicea (Camuffo et al., 2010a,b). The Rete Medicea set up measuring stations in Italy (Florence, Vallombrosa, Cutigliano, Bologna, Parma, and Milan) and elsewhere (Paris; Innsbruck, Austria; Osnabrück, Germany; and Warsaw, Poland) (Camuffo, 2002). Using standardized protocols and instruments sent out from a single workshop, daily temperature measurements were taken and sent to Florence, until the closure of the Accademia del Cimento put an end to the network. Another seventeenth-century Italian meteorological data set was the work of Bernardino Ramazzini (1633-1714), professor of medicine at Modena, a pioneer of epidemiology, and perhaps one of the inventors of the barometer. His Ephemerides Barometricae 1694, published in 1695, include "daily observations of air pressure, wind direction (in quarters), state of the sky and [the frequency of] precipitation ... for the calendar year 1694," elsewhere recorded as exceptionally cold (Ramazzini, 1695, 1718; Camuffo et al., 2010a).

By the late seventeenth century, daily meteorological observations were also being recorded in London and Paris (Cornes et al., 2010), and the expansion of meteorological networks accelerated greatly during the eighteenth century. Official scientific organizations played a key role: in England, the Royal Society (founded 1660); in France, the Société Royale de Médécine (1776-1789), in Bavaria, the Bayerische Ephemeriden (Bavarian Academy of Science, 1781-1789) and, for Germany, Austria, and Switzerland, but also regions as distant as Russia, Greenland, and Massachusetts, the short-lived Mannheim Societas Meteorologica Palatina (1781-1795). Alongside these quasi-official networks, a diverse range of groups and individuals recorded instrumental data. These included astronomical observatories and expeditions, medical institutions (e.g., hospitals) and professionals (e.g., doctors and ships' surgeons), military bodies (e.g., engineering corps), consulates and consular officials, botanic gardens, pilot and signal stations, lighthouses, port authorities (e.g., harbormasters), shipping companies, missionaries, and learned societies, while data are also preserved by diarists, newspapers, government gazettes, pamphlets, and other archival and published records. Such early observational networks and bodies often provided the basis for the emergence of National Meteorological Services that would characterize the mid-nineteenth century. For further detail on the development of meteorological networks in this period, see Camuffo et al. (2010a,b, and references therein).

Recovering eighteenth-century meteorological data series from scattered archives and publications is an arduous task, and the data quality is varied and often poor. Nevertheless, the eighteenth century saw the beginnings of widespread, continuous meteorological observation, and a number of very long, high-quality series of pressure, temperature, and precipitation observations were made in the Mediterranean region (Figure 2.1). Camuffo et al. (2010a,b) have recovered, collated, and analyzed

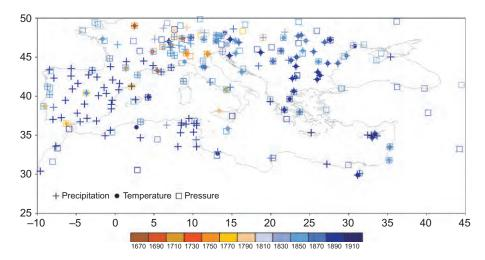


Figure 2.1 Monthly Mediterranean, temperature, precipitation, and surface pressure observations that cover >100 years. Symbols correspond to the climatic variables and colors denote the starting decade of the time series (the compilation is from different recent digitization efforts and outcome of EU projects and national programs). (For interpretation of the references to color in this figure legend, the reader is referred to the web version of this book.)

early continuous instrumental observations from Mediterranean regions including Italy, France, Spain, and Portugal; in some cases, these cover 350 years.

In Europe and the Mediterranean, the mid-nineteenth century saw the establishment of National Meteorological Services. Once the telegraphic network was established, in the 1860s and 1870s, National Meteorological Services often gathered weather observations from neighboring countries and territories, material that is often published in their Daily Weather Reports (DWRs). In the same decades, there emerged a tradition of exchanging meteorological publications and Yearbooks between the different National Meteorological Services. Simultaneously, each of the major European powers extended these systems into their colonies, so as to cover much of the world. Thus, nineteenth-century data series for given meteorological stations can often be enriched or improved by examining a wide range of publications, not only by the relevant National Meteorological Service but also from nearby countries or the archives of the colonial powers, which may confirm previously known observations or, crucially, supply additional or missing data.

Across the Mediterranean region, the DWRs, Yearbooks, and other publications of the early French, English, Spanish, Portuguese, Dutch, German, Russian, Italian, Algerian, Egyptian, Ottoman, and Austro-Hungarian National Meteorological Services preserve a wealth of overlapping weather observations. For example, for North Africa, weather observations for Morocco, Algeria, Tunisia, and Libya can be found in a mix of French, English, Algerian, and Italian sources, while for Egypt, the Middle East, and the Balkans, such material occurs in Egyptian, French, Italian, Greek, English, Ottoman, Russian, and Austro-Hungarian publications. These sources have been vital in

current efforts under Atmospheric Circulation Reconstructions over the Earth (ACRE, http://www.met-acre.org; Allan et al., 2011) to recover, image, and digitize long historical terrestrial weather observation series, with emphasis on pressure series for important locations in the region, such as those from Malta, Cyprus, Constantinople/Istanbul, and Baghdad.

In recent years, national, European, and international initiatives, including EU programs and projects, have been launched to recover, collate, and translate into modern terms climate data sets from these archives and early publications, making them available to scientists today. Overall, those projects and initiatives are yielding increasing quantities of monthly, daily, and subdaily instrumental data, which can then be combined, imaged, digitized, and homogenized across the entire Mediterranean sector (Figures 2.1 and 2.2).

Recent and ongoing national and international data rescue and digitization initiatives have laid the groundwork for future efforts to integrate historical instrumental data with non-instrumental approaches, so that soon it should be possible for all such weather data to be assimilated into historical surface-input-only reanalyses, like those being facilitated by the international Atmospheric Circulation Reconstructions over the Earth (ACRE) initiative (www.met-acre.org; Allan et al., 2011). This work will require recovering historical weather data, including instrumental data, from a wide range of repositories, some of which, such as the Ottoman and Venetian archives, are as yet little known to climate scientists.

Records of climate variability and change in the form of instrumental meteorological data are the cornerstones of our understanding and, ultimately, prediction of climate. But regional climate analyses from such data demand long, reliable, and continuous time series, with good spatial distribution and density. High-density data sets support accurate representation of climate variability across space and yield richer reconstructions of climate processes ongoing in the study area. By contrast,

¹The World Meteorological Organization (WMO) Mediterranean Climate Data Rescue (MEDARE, www. omm.urv.cat/MEDARE/index.html) initiative focuses on the Greater Mediterranean Region (GMR). The European Climate Assessment & Dataset (ECA&D, http://ecad.knmi.nl); the European Climate Support Network (ECSN, www.eumetnet.eu.org/ECSN_home.htm); the Portuguese Signatures of Environmental Change in the Observations of the Geophysical Institutes (SIGN, www.idl.ul.pt/SIGN) project; the sixth EU-FP IP Climate Change and Impact Research: the Mediterranean Environment (CIRCE, www. circeproject.eu); the Historical Instrumental Climatological Surface Time Series of the Greater Alpine Region (HISTALP, www.zamg.ac.at/histalp); and the ALP-IMP projects (www.zamg.ac.at/ALPIMP) focused on the Greater Alpine region. The Atmospheric Circulation Reconstructions over the Earth (ACRE, www.met-acre.org; Allan et al., 2011) initiative; the International Environmental Data Rescue Organization (IEDRO, http://www.iedro.org); the Climate Database Modernization Program (CDMP) of the National Oceanographic and Atmospheric Administration (NOAA, http://www.ncdc.noaa.gov/ oa/climate/cdmp/cdmp.html); the International Surface Temperature Initiative (www.surfacetemperatures.org); the Climate, Health and Environment: Data Rescue and Modeling (CHEDAR, www.lsce. ipsl.fr/en/Phocea/Vie_des_labos/Ast/ast_visu.php?id_ast=283); the Mediterranean Climate Variability and Predictability (MedCLIVAR, www.medclivar.eu) program, the Observations Phenologiques pour reconstruire le climat de l'Europe (OPHELIE, www.ipsl.jussieu.fr/~ypsce/ophelie.html) project, EU Sixth Framework Programme (FP6), IP MILLENNIUM, the EU FP4 and FP5 projects Mediterranean Desertification and Land Use (MEDALUS), ADVICE, and IMPROVE.

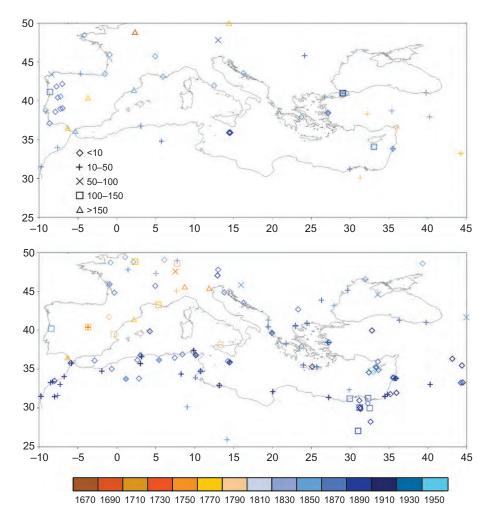


Figure 2.2 Daily surface pressure observations in the Mediterranean from the ACRE project (www.met-acre.org). Top: Digitized time series; Bottom: Identified time series available in archives, not yet digitized or currently digitized. Colors denote the starting decade and the symbols the length of the daily time series. (For interpretation of the references to color in this figure legend, the reader is referred to the web version of this book.)

geographically sparse data sets cannot adequately represent the area of interest, since spatial variation cannot be precisely resolved (notably, in relation to orography, but also to smaller-scale factors). The timescale on which a meteorological variable is measured also constrains climate analysis in various ways. For example, seasonal features can be derived from data with monthly resolution, but the assessment of extreme events requires daily, even subdaily, data collection, as well as high spatial resolution (Xoplaki, 2002; Kuglitsch, 2010; Toreti, 2010). Long, widespread, and reliable instrumental information is also crucial for statistical calibration/verification

and reconstruction of past climates, together with careful analysis and knowledge of the statistical properties of the climatic variables under study.

Furthermore, even for instrumental data, a variety of uncertainties can impede analysis if these were not directly addressed during the developmental phase. Problems of this kind affect the majority of early instrumental data series, despite efforts at standardization going back to the seventeenth century's *Rete Medicea*. Such uncertainties include changes in station location and in the environment around the station; changes in instruments, instrument malfunctions, miscalibrations, and variation over time in instrumental biases; inadequate spatial resolution, temporal resolution, and data set length; changes in temporal and spatial sampling and aliased temporal sampling; and biases introduced in the context of data assimilation and model reanalysis (NOAA, Climate Program Office).

2.3 Ships' Logbooks from the Mediterranean as Quasi-Instrumental Climate Information

Among the most comprehensive sources for historical climatology are ships' logbooks. For the Mediterranean region, centered around its sea, the abundant marine data found in these sources provides a crucial complement to historical terrestrial and island data series (see Section 2.2). Logbook information sheds light most distinctively on storm histories, while also recording wider spatial patterns, as reflected by the tracks and intensities of storms and similar high-impact phenomena. This type of data also facilitates important comparisons, cross-checks, quality control, and homogenization of sources from different platforms: for example, land-based harbor and port station series can be checked against records from marine vessels at anchor in the same locations. Several European institutions hold these logbooks, including examples dating to the late seventeenth century or even earlier (Wheeler and Garcia-Herrera, 2008; Woodruff et al., 2011). They contain firsthand information about the weather ships encountered and records that can yield very long and highly resolved climate series, thus providing a unique source of early marine meteorological observations. Unfortunately, up to the second half of the nineteenth century, the vast majority of ships did not carry meteorological instruments; data from such logbooks are therefore—with some partial exceptions—noninstrumental.

Logbook data can be categorized under three basic headings: wind direction, wind force (usually estimated by reference to the state of the sea), and general notes on the weather. In long climatic time series reconstructed from ships' logbooks, wind force and direction are the key parameters (Jones and Salmon, 2005; Gallego et al., 2005, 2008; Küttel et al., 2010). Wind-force records, however, suffer profoundly from homogeneity problems. Before about 1850 (varying by country), ships' logbooks did not use quantitative or, often, even standardized qualitative wind-force scales. To represent an early wind-force record in terms of a current scale, the descriptor must be analyzed and converted to a numerical wind velocity. This method, known as "content analysis" (Prieto et al., 2005), introduces an uncertainty that is difficult to quantify.

In contrast to wind force, early measurements of wind direction can be regarded as quasi-instrumental observations. Wind direction was usually recorded with respect to magnetic north, and magnetic variation can easily be corrected for, so that wind direction involves negligible uncertainty. Wheeler et al. (2010) developed a "westerly index" over the English Channel, defined as the percentage of days in a month when winds came from the west (on a four-point scale), which covered the period 1685–1750. This index tracks wind direction only, so it is free of the uncertainty associated with wind-force records. In order to compare the index with current measurements of climate variables, it was extended forward from 1750 to 2008 using modern instrumental marine databases, including CLIWOC (Climatological Database for the World's Oceans 1750–1850) (Garcia-Herrera et al., 2005) and ICOADS (International Comprehensive Ocean-Atmosphere Data Set), and data recovered from British archives on an ad hoc basis.

Although ICOADS currently has some data back to 1662, its information for the Mediterranean prior to 1849 is scarce. By contrast, the abundance of ICOADS data for the Mediterranean after 1850 means that Mediterranean indices up to the present time can be generated using this database alone. Expansion of Mediterranean marine indices back in time therefore begins with the recovery of observations made before 1850. Much relevant data can be abstracted from the National Archives at Kew, United Kingdom (TNA below). As part of the work of the Mediterranean Climate Variability and Predictability (MedCLIVAR) network, marine data from the Royal Navy in the Mediterranean between 1680 and 1850 has been examined (Alvarez-Castro, 2008); preliminary results appear in Luterbacher et al. (2006). As of the beginning of 2011, digitization of these data is still in progress, but the availability of wind-strength and direction records over the Mediterranean for the period 1673–2010 can already be assessed (Figure 2.3). This initial overview suggests that Royal Navy records at TNA cover the western Mediterranean better than the eastern Mediterranean (Alvarez-Castro, 2008).

As Figure 2.3 shows, coverage in Royal Navy records at TNA becomes quite good from 1710 on: for most years, between 1000 and 10,000 daily observations are preserved. From 1900 (with the exception of the World War I and II periods), 50,000 to more than 100,000 data entries per year are available. Prior to 1710, some years are still entirely absent, and there is an important gap between 1814 and 1820. The logbooks corresponding to these years are, very likely, archived at TNA, but for unknown reasons, the index documents used to locate the original logbooks cannot be found. Without these indices, the identification of ships that sailed the Mediterranean and the location of their logbooks is extremely time consuming, and has not yet been attempted. The survey presented in this section, therefore, considers only data currently available in public databases or already localized at TNA. It is certain that the gaps in British logbook records before 1710 can be filled, whether by locating nonindexed documents deposited at TNA, or by using records held at the National Maritime Museum in Greenwich or at the British Library. Archives in other European and Mediterranean countries, including France, Italy, Turkey, Greece, and Egypt, as well as the United States for the end of the period, certainly hold additional unexploited information for the seventeenth to nineteenth centuries. The abundant

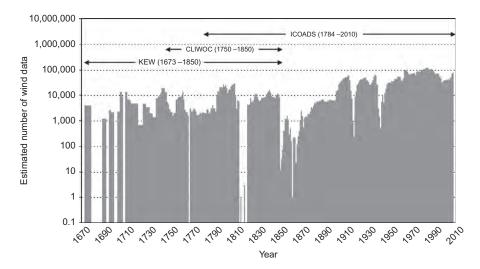


Figure 2.3 Estimation of the data availability for the wind strength and direction in the Mediterranean Sea between 1673 and 2010 from the evidences of The National Archives at Kew, CLIWOC, and ICOADS databases.

quasi-instrumental wind data preserved in ships' logbooks could, as the results for the English Channel suggest (Wheeler et al., 2010), be used to create new climatic indices that would provide powerful new tools to characterize high-frequency atmospheric circulation variability, including storm climatology, for the Mediterranean region. Logbook data can also be included in future multiproxy reconstructions and used to calibrate new climate proxies. Together with the results of projects such as CLIWOC, studies of ships' logbooks are laying the groundwork for future efforts to integrate instrumental with noninstrumental approaches, holding out the promise that all such weather data will eventually be assimilated into historical surface-input-only reanalyses (i.e., ACRE, http://www.met-acre.org; Allan et al., 2011).

2.4 Tree-Ring Information from the Mediterranean

A total of 847 tree-ring width (TRW) site chronologies were downloaded from the International Tree-Ring (ITRDB, http://www.ncdc.noaa.gov/palaeo/treering.html) or provided through personal contacts. The TRW data come from various species. Spruce (*Picea abies*; 228 sites), fir (*Abies alba*; 137), Scots pine (*Pinus sylvestris*; 111), and larch (*Larix decidua*; 79) are the dominant conifers. Data are located within 30°N to 50°N and 10°W to 40°E (Figure 2.4), with a clear focus on the Alpine arc. Site elevations range from 0 to 2500 m above sea level (asl). The highest site is located in the Spanish Pyrenees (Büntgen et al., 2008, 2010b). Many of the currently available chronologies do not cover a sufficient time span to address climate conditions during Medieval and earlier periods. One limitation is the age of the oldest trees available: the mean

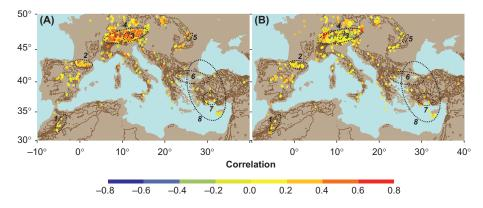


Figure 2.4 Location and climate sensitivity of 847 TRW chronologies within the GMR. Pearson's correlation coefficients are computed against gridded JJA: (A) temperature and (B) precipitation indices. Black circles refer to climate reconstructions >600 years (see Table 2.1 for details).

Table 2.1 Summary Information of the Tree Ring-Based Climate Reconstructions >600 years as Introduced in Figure 2.1 and Detailed in Figure 2.2

Site	Location	Period	Signal (Parameter)	Seasonality	Reference
1	Atlas Mountains, Morocco	AD 1049–2001	Drought (PDSI)	FMAMJ	Esper et al. (2007)
2	Pyrenees Mountains	AD 1260–2005	Temperature (°C)	MJJAS	Büntgen et al. (2008)
3	Austrian Alps	500 BC-AD 2003	Temperature (°C)	JJA	Nicolussi et al., in preparation
4	Alpine Arc	ad 951–2004	Temperature (°C)	JJ	Büntgen et al. (2009)
5	Rumanian Carpathians	AD 1163–2005	Temperature (°C)	JJ	Popa and Kern (2009)
6	Aegean Region	ad 1089–1989	Precipitation (mm)	MJ	Griggs et al. (2007)
7	Southwest Turkey	ad 1334–1998	Precipitation (mm)	MJ	Touchan et al. (2003)
8	Eastern Mediterranean	ad 1400–2000	Precipitation (mm)	MJ	Touchan et al. (2005)

number of rings per sample at the site level ranges from 50 to 1081 years, with an average time span of 188 years. The oldest trees (*Cedrus atlantica*) have been found in the Atlas Mountains in Morocco (Till and Guiot, 1990; Serre-Bachet et al., 1992; Glueck and Stockton, 2001; Esper et al., 2007; Touchan et al., 2008) and Algeria

(Touchan et al., 2010) and in southern France, where living larch (*Larix decidua* Mill.) trees date back into the first millennium (Serre, 1978). Similarly old trees have also been reported in the Balkan Peninsula. Recent pines (Pinus heldreichii Christ.) in Albania date back to AD 617 (Seim et al., 2010), and in Bulgaria, they roughly span the past millennium (Panayotov et al., 2010). In the east Mediterranean, absolute chronologies of Quercus sp. and Juniperus sp. from the Aegean-Anatolia region cover the past millennium (Touchan et al., 2003, 2005, 2007; Griggs et al., 2007). Anatolia and Cyprus have yielded large population sample series of Pinus nigra covering more than half of the past millennium (Köse et al., 2011; Kulick et al., n.d.). Similar data on Juniperus phoenicia and Cedrus libani exist for the Levant (Touchan et al., 1999, 2005, 2007) and for Cedrus brevifolia from Cyprus (Rich et al. 2012). Long-timespan tree information for the Iberian Peninsula is scarce, but some promising data are now available. Génova and Cancio (1999), Génova (2000), and Manrique and Cancio (2000) reported on the existence of 400-year-old forest sites in the center of the Iberian Peninsula; exciting new work in southern Spain reported at EuroDendro 2011 by M. Domínguez-Delmás of a 700-year old Pinus nigra chronology raises high hopes for the future. Since the preservation of long-term variability in most of the existing Iberian studies may be limited because of the detrending applied, and since their results are not always publicly available, ongoing joint tree-ring research on the Iberian Peninsula is a very high priority (Gonzalez-Rouco, personal communication).

Tree-ring data from the Alpine arc provides crucial evidence for climate variation, since the region's harsh growing conditions make tree growth particularly sensitive to fluctuations in temperature (Figure 2.4A), a factor central to previous paleoclimatic reconstructions (Frank and Esper, 2005; Battipaglia et al., 2010; Corona et al., 2010). TRW formation controlled by temperature can also be found in the Pyrenees (Schweingruber, 1985). Studies of sub-Alpine forest (Ruiz-Flaño, 1988; Rolland and Schueller, 1994; Camarero et al., 1998; Tardif et al., 2003; Andreu et al., 2007) and tree-line responses to climate change (Camarero and Gutiérrez, 2004; Camarero et al., 2005; Wiegand et al., 2006) have so far focused on local scales and living trees, but have never been used for reconstruction purposes. Larger compilations of maximum latewood density (MXD) measurements from relict wood and temporal calibration against different climatic variables are still lacking (Büntgen et al., 2010b). Additional, more scattered temperature-sensitive sites have been identified in the northern Apennines (Carrer et al., 2010), the Balkans (Panayotov et al., 2010; Seim et al., 2010), and the northwestern and southern Carpathians (Büntgen et al., 2007; Popa and Kern, 2009). Radial growth responses to changes in warm-season temperatures of higher-elevation conifers in southern Spain are still under debate (Dorado Linan, personal communication).

Heterogeneous growth-climate response patterns are obtained when TRW chronologies are correlated with June-August precipitation totals (Figure 2.4B). The highest correlations between TRW and summer precipitation are found in Iberia (Richter et al., 1991; Génova and Cancio, 1999; Génova, 2000; Manrique and Cancio, 2000), and southern France (Brewer et al., 2006; Nicault et al., 2008). Some lower-elevation sites in the Swiss Alps (Affolter et al., 2010), in the Vienna basin and Slovakia (see Büntgen et al., 2010a, for a European overview), and in southern Turkey (Akkemik and Aras, 2005; Touchan et al., 2003, 2005, 2007, 2008, 2010)

also reflect fingerprints of hydroclimatic variability. Because of their pronounced growth-climate sensitivity and longevity, Cedrus atlantica in northern Africa and Pinus nigra and P. sylvestris north of the Mediterranean Sea are most suitable for dendroclimatic studies. Negative correlations between TRW chronologies and summer precipitation are obtained from higher elevations in the Alps and Balkan Mountains that have been demonstrated to reflect a distinct temperature signal, most likely reflecting the inverse relationship between summer temperature and precipitation (Figure 2.4). Tree-ring chronologies that cover several centuries to millennia have been developed for mountainous terrain where harsh growth conditions reduce growth rates, less anthropogenic pressure (e.g., felling, burning, and pasturing) persisted, and historical construction timber exists. However, lower-elevation sites that most likely reflect stronger signals of summer drought generally do not cover more than 250-300 years (Nicault et al., 2008) and have not been a focus of much past research; among others, the Malcolm and Carolyn Wiener Laboratory for Aegean and Near Eastern Dendrochronology at Cornell University has been attempting to address this weakness in existing data through extensive collection and building of lower-elevation chronologies of *P. brutia* in Cyprus and *P. halepensis* in the southern Levant (Griggs et al. in prep; PhD project of B.E. Lorentzen: Manning pers. comm.). Additional tree-ring parameters, such as stable isotopes, provide a promising source to capture other environmental factors (Treydte et al., 2007).

The temporal evolution of eight local- to regional-scale tree ring-based climate reconstructions reveals a rather complex picture of past climate variability. Only one record spans the entire past two millennia (Figure 2.5). Data include one reconstruction of spring/summer drought (Palmer Drought Severity Index (PDSI)) from Morocco (Esper et al., 2007), four records that reflect summer temperatures in the Pyrenees (Büntgen et al., 2006, 2010b; Morellón et al., 2012), the Alps (Büntgen et al., 2005, 2006, 2009; Nicolussi et al., in preparation), and the Carpathians (Popa and Kern, 2009), as well as three reconstructions of spring/summer precipitation in the eastern Mediterranean (Griggs et al., 2007; Touchan et al., 2005, 2007). See Figure 2.5 for the reconstructed climate histories and Table 2.1 for further information on the data used.

Overall, these data indicate that the hydroclimate of North Africa was generally drier before ~1350, characterized by a transition period until ~1450, then generally wetter until the 1970s. Superimposed on this long-term behavior are distinct decadal fluctuations, including current drought since the early 1980s (Esper et al., 2007). The temperatures of the Pyrenees were warmer than average in the fourteenth and fifteenth centuries, as well as in the twentieth century. A prolonged cooling occurred from ~1450 to 1850. Six of the ten warmest decades fall in the twentieth century, whereas the remaining four are reconstructed for 1360-1440 (Büntgen et al., 2008, 2010b). In the Alps, temperatures begin to increase ca. 600, reaching Roman levels again in the early 800s. Temperature variability was lower during ~700-1300. Colder summers, corresponding to the Little Ice Age (LIA), are characteristic of the period ca. 1300-1850. More recent anthropogenic warming registered in these data is unprecedented in the light of past natural variability (Büntgen et al., 2009; Nicolussi et al., in preparation). The Carpathian temperatures agree well with those of the Alps, showing the cold summers associated with the LIA from 1370 to 1630, followed by cold decades again in 1820 and 1840. Recent warming is most

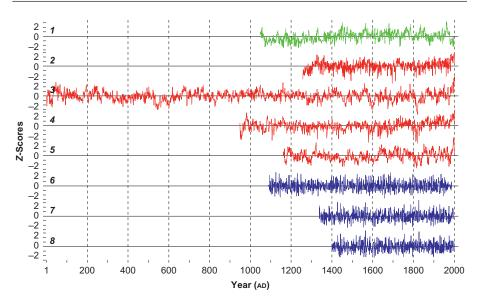


Figure 2.5 Climate reconstructions >600 years as introduced in Figure 2.4, after Z-transformation over their individual lengths. Green, red, and blue colors refer to drought, temperature, and precipitation sensitivity, respectively. (For interpretation of the references to color in this figure legend, the reader is referred to the web version of this book.)

pronounced from the 1980s onward (Popa and Kern, 2009). Precipitation measurements for the Mediterranean are restricted to high-frequency, interannual to decadal-scale variations and cover time spans ranging from 350 (Turkey, Jordan) to 1000 (Algeria, Morocco) years. Results are in line with other studies from the eastern Mediterranean and Middle East (Touchan et al., 1999, 2003, 2005, 2007, 2008, 2010; D'Arrigo and Cullen, 2001; Akkemik and Aras, 2005; Akkemik et al., 2005, 2008; Griggs et al., 2007). These records, however, do not allow conclusions to be drawn regarding long-term hydroclimatic changes, since the individual ring-width measurement series have been standardized in a manner that eliminates any possible lower-frequency variability.

For the eastern Mediterranean, the enormous existing data pool could fruitfully be reanalyzed, with the overall aim of preserving the full range of past natural and recent anthropogenic hydroclimatic variability. Current endeavors in developing multicentennial to millennium-long composite TRW and MXD chronologies from across the Balkan Peninsula—Slovenia, Croatia, Bosnia, Herzegovina, and Montenegro (Levanič, personal communication), as well as Albania (Levanič and Toromani, 2010; Seim et al., 2010) and Bulgaria (Panayotov et al., 2010)—should soon yield results that enhance our knowledge of past variation in both warm-season drought and temperature. Further, enormous efforts already underway to collect historical and archaeological wood remains in the eastern Mediterranean should make it possible to extend the TRW network toward the Near East, and prior to the Common Era (T. Wazny, personal communication; Kuniholm, 1996; Kuniholm

et al., 2007; Manning et al., 2012). A dendrochronology covering >1500 years already exists from that region, placed within ±5 calendar years with 95% confidence limits, based on long-floating but near-absolutely dated *Juniperus* sp. and other conifer species (Manning et al., 2001, 2010). While work on historical construction timber and archaeological wood has indicated that in some cases provenance might be a critical issue (Tegel, personal communication), this may provide the impetus to develop isotopic records from such archaeological tree-ring records, since these isotopic records tend to record a regional rather than a local signal (Gagen et al., 2007; Andreu et al., 2008).

2.5 Speleothem Information from the Mediterranean

Speleothems (stalagmites, stalactites) are cave deposits that form when calcium carbonate precipitates from degassing solutions as they seep into limestone caves. During the past decade, speleothems have emerged as one of the highest quality archives now available for continental climate variability. Stalagmites in particular can now yield precisely dated and highly resolved records of either precipitation or temperature (Mangini et al., 2005; Zhang et al., 2008; Baker and Bradley, 2010). This climate archive has several strengths: it can potentially provide long records (10³–10⁴ years) at temporal resolution as high as subannual, with very precise chronologies (Cheng et al., 2009). Yet, by comparison to other terrestrial climate archives, such as lake sediments or tree rings, speleothems remain underexploited. This is particularly true for the Mediterranean: although karst areas and caves are abundant, very few stalagmite records covering the late Holocene (last 2k years) have been constructed so far (Figure 2.6).

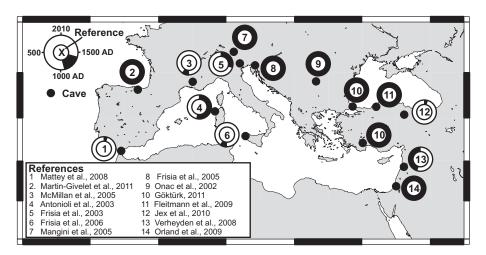


Figure 2.6 Geographical distribution of speleothem-based climate reconstructions. The filled section of the "wheel-diagram" shows the timer interval represented by each record. Assigned numbers denote references listed in the inserted text box.

The analysis of speleothems involves measuring various physical and chemical parameters, yielding information on precipitation, temperature, and other aspects of the environment (McDermott, 2004). The three most frequently measured parameters are the oxygen (δ^{18} O) and carbon (δ^{13} C) isotope ratios found in stalagmite calcite and the thickness of annual growth layers (Frisia et al., 2003; Orland et al., 2009). In principle, stalagmite δ^{18} O values depend on the isotopic composition of cave drip water and therefore of precipitation. In turn, climatic effects influence $\delta^{18}O$ in precipitation; these include temperature, seasonality, and the origin and quantity of precipitation (Lachniet, 2009). Stalagmite δ¹³C values depend on a number of processes including: (1) changes in surface vegetation (the proportion of C3 to C4 photosynthetic pathway plants), (2) soil microbial activity, and (3) changing rates of kinetic fractionation as calcite precipitates (in turn, due to changes in drip rates or cave air pCO_2). As most of these processes are ultimately governed by temperature and precipitation, calcite δ^{13} C values are a suitable proxy for moisture (Fleitmann et al., 2009). Finally, the supply and Ca content of drip water largely govern the rate at which speleothems grow, typically by the annual deposition of calcite bands ranging in thickness from 0.1 to 0.8 mm. Comparison of annual bands in stalagmites with instrumental time series of precipitation and temperature reveals that thicker bands correlate with either higher temperatures (Frisia et al., 2003) or higher effective moisture (Fleitmann et al., 2009). To date, very few stalagmite-based paleoclimate reconstructions exist for any part of the Mediterranean, and most studies have focused on centennial- to millennial-scale change. Figure 2.6 shows the location of speleothem records that cover any period from the past century up to the last 2k years. Many of these records are rather short (Antonioli et al., 2003; Mattey et al., 2008; Jex et al., 2010, 2011), fragmentary (Orland et al., 2009), or coarsely resolved (Bar-Matthews et al., 2003; Verheyden et al., 2008). But even though few speleothem time series covering the last 2k years have been published, these already show that high-quality time series of temperature and precipitation can be constructed from this recently developed paleoclimate archive.

As yet, few studies of speleothems from Mediterranean-region caves have tried to construct quantitative records of temperature and precipitation. To our knowledge, the only examples published to date are those from Spannagel Cave in Austria (point 6 in Figure 2.6; Mangini et al., 2005) and Akçale Cave in Turkey (point 11 in Figure 2.6; Jex et al., 2010). Only the work of Mangini et al. (2005) involves speleothem time series extending far back before the availability of instrumental data and thus begins to develop the promise of this new climate proxy for paleoclimate reconstruction. For Spannagel Cave, Mangini et al. (2005) found a strong correlation between stalagmite $\delta^{18}O$ and alpine yearly air temperatures. Based on a transfer function, Mangini et al. (2005) found that mean annual air temperature varied between 0°C and 2.7°C, with an uncertainty of ±0.3°C over the past 2k years. During the Medieval Climate Anomaly (MCA; AD 800-1300), temperatures were higher than the modern mean temperature of 1.8°C (Figure 2.7). The lowest temperatures, around 0°C, were observed during the Maunder Minimum (end of the seventeenth/early eighteenth century). Other studies published to date focus on correlating speleothem parameters with contemporary instrumental data, thus developing our

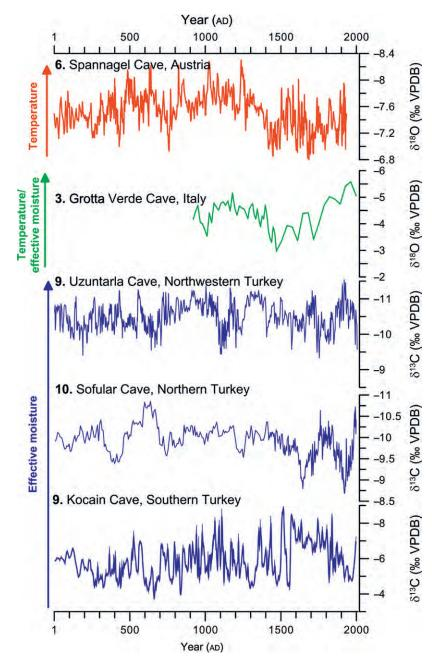


Figure 2.7 High-resolution stalagmite isotope profiles (oxygen and carbon) from Spannagel Cave in Austria (Mangini et al., 2005), Grotta Verda Cave in Italy (Antonioli and Frisia et al., 2003), Sofular Cave in northern Turkey (Fleitmann et al., 2009; Göktürk et al., 2011), Urzuntala Cave in northwestern Turkey (Göktürk, 2011), and Kocain Cave in southern Turkey (Göktürk, 2011).

understanding of the factors likely to control variation in these parameters for earlier periods and perhaps for other sites as well, but not as yet contributing directly to paleoclimate reconstruction. For a stalagmite from northeast Turkey, Jex et al. (2010) correlated $\delta^{18}O$ with instrumental data, finding the strongest correlation between $\delta^{18}O$ and the total quantity of late autumn–winter precipitation (October–January), smoothed by 6 years as storage and event water mixed in this particular karst system. Although the stalagmite studied began to form around AD 1750, published data covered only AD 1961–2005. Similarly, in New St. Michaels Cave in Gibraltar (point 1 in Figure 2.6), Mattey et al. (2008) developed an oxygen and carbon isotope record with bimonthly resolution for the period between 1951 and 2004, unique not only for its temporal resolution but also for its accurate dating. Stalagmite $\delta^{18}O$ correlates especially closely with $\delta^{18}O$ of winter precipitation. This result extends our understanding of factors governing $\delta^{18}O$ and $\delta^{13}C$ in speleothem calcite, which should help interpret samples from other caves. But the study did not extend climate data for Gibraltar before the period covered by instrumental records.

Martín-Chivelet et al. (2011) reconstructed the surface temperature changes for the last 4000 years in the northern part of Castilla-León, in northern Spain using a high resolution of carbon stable isotope records of stalagmites from three caves separated several tens of kilometers away in N Spain. The record shows a warm period 2500 -1650 yr BP (Roman Warm Period), with maximum temperatures between 2150 and 1750 yr BP, from 1650 -1350 yr BP a cold interval (Dark Ages Cold Period), with a thermal minimum at ~1500 yr BP. Also, Martín-Chivelet et al. (2011) show also generally warm conditions from 1350 -750 yr BP (Medieval Warm Period) punctuated by two cooler events at ~1250 and ~850 yr BP followed by lower temperatures during the subsequent period 750 -100 yr BP (Little Ice Age) with extremes occurring at 600 -500 yr BP, 350 -300 yr BP. The last 150 years, characterized by rapid but no linear warming (Modern Warming). Annually laminated stalagmites from Grotta di Ernesto (point 4 in Figure 2.6; Frisia et al., 2003), northern Italy, show a close correlation between growth rate and temperature, with thinner annual layers correlating with lower temperatures. Thin and dark layers are reported for the intervals between AD 1650 and 1713 and from AD 1798 to 1840, which coincide with low solar activity (Maunder Minimum and Dalton Minimum).

Currently, paleoprecipitation records are almost entirely lacking for the eastern Mediterranean. Speleothems promise to be one of the climate proxy archives best suited for reconstructing precipitation on a local to regional scale; speleothem studies, therefore, hold great promise for filling this gaping hole in our knowledge of Mediterranean paleoclimates. Stalagmites have been collected in three different regions of Turkey (points 9, 10, and 11 in Figure 2.6), and several records cover the last 2k years continuously at high resolutions (monthly to pentadal) (Fleitmann et al., 2009; Göktürk et al., 2011; Göktürk, 2011). A 250-year-long, seasonally resolved oxygen and carbon isotope record from a stalagmite from Sofular Cave (point 10 in Figure 2.6) shows a strong correlation with the amount of precipitation and thus effective moisture (Figure 2.7), once again demonstrating that stalagmites can record local- to regional-scale hydrological changes. A longer record from Sofular Cave (Fleitmann et al., 2009), covering the last 2k years continuously, shows a long-term decrease in precipitation and effective moisture, but no distinct MCA or LIA.

Remarkably, none of the three stalagmite records from Turkey strongly expresses the MCA or LIA (Göktürk et al., 2011; Göktürk, 2011). A stalagmite from Kocain Cave in southern Turkey yielded the clearest MCA and LIA pattern, indicating decreased precipitation during the MCA, then a wetter LIA, consistent with models simulating the MCA (Graham et al., 2011). All three stalagmite time series from Turkey reveal multidecadal drought episodes prior to the twentieth century, during which spring–summer precipitation was considerably lower than today. This indicates that the aridification trend postulated for present-day Turkey remains within the range of natural climate variability over the past two millennia, at least in western Turkey (Göktürk et al., 2011; Göktürk, 2011). Supporting the same inference, instrumental records from western Turkey do not reveal statistically significant changes in precipitation (Xoplaki, 2002). Thus, ongoing desertification in Turkey is best explained by destructive land use, including excessive grazing, urbanization, soil erosion, and unsustainable fire patterns. As yet, human-induced climate change is not implicated (Çetin et al., 2007).

Further south, a stalagmite from Soreq Cave in Israel was analyzed at very high resolution for ca. AD 1–1100 (point 13 in Figure 2.6; Orland et al., 2009). Underlying dating precision, however, is not of equally high resolution, and coverage is irregular (Orland et al., 2009; see especially Table 2.1 and Figure 2.6). Based on studies of the modern water-carbonate system in Soreq Cave (Bar-Matthews et al., 1996), δ^{18} O calcite values are interpreted to relate to changes in the amount of winter and spring precipitation and, on shorter timescales, to changes in seasonal distribution of precipitation. Based on the linear correlation between annual precipitation and annual average δ^{18} O, Orland et al. (2009) found a decrease in average annual precipitation of 300–400 mm (with respect to current conditions) between AD 100 and 700, with abrupt shifts at AD 100 and 400. This reconstruction of a long-term trend toward lower annual precipitation correlates with some claims for a drop of 10–15 m in the level of the Dead Sea between 100 BC and AD 700 (Bookman et al., 2004) – but runs counter other reconstructions (Migowski et al. 2006; cf. also Rambeau and Black 2011, Figure 7.2, 99).

Since karst formations extend across broad areas throughout the Mediterranean region, and limestone caves are numerous, there is endless potential to expand and improve stalagmite-based climatic reconstructions for the region. Meaningful comparison with data from other climate proxies, such as tree rings (see Section 2.4), demands that future stalagmite records be of high quality, with high temporal resolution. However, at least three serious obstacles remain. First, even from stalagmites showing clearly visible annual layers, it can be very difficult to construct annually resolved time series. At the same time, since thorium concentrations in many stalagmites are very low, it is difficult to date nonlaminated late Holocene stalagmites by the uranium (U)-series method, leaving typical age uncertainties for stalagmites younger than 2k years in the 5-50-year range. Second, speleothem-based climate transfer functions, in order to be applied to long speleothem time series, require the prior availability of high-quality cave-monitoring data. But relevant extended cave-monitoring data are largely absent, strictly limiting our understanding of the most frequently used speleothem climate proxies (δ^{18} O, δ^{13} C, annual layer thickness, and trace elements). Third, multisample and multiproxy (stable isotopes, annual layer thickness, trace elements) approaches are needed even to begin defining the uncertainties associated with individual speleothem proxies. However, such approaches demand that samples be included from several caves within one region, a substantial additional requirement. The most important task for the next few years, then, will be to identify caves we know must exist—for example, in karstic terrain—across the Mediterranean, which can be studied with careful attention to known sources of uncertainty so as to yield high-quality samples covering all of the last 2k years.

2.6 Paleoflood and Storm Records from the Mediterranean

Mediterranean river hydrology strongly reflects the seasonal distribution of precipitation (Xoplaki, 2002; Thornes et al., 2009). The river flow regime in the region is characterized by maximum discharge during the cold season, minimum discharge in the summer, and extreme variability on both seasonal and annual timescales, with peak discharges frequently more than 50 times average flows. Past hydrological records reflect similar hydroclimatic variability, with wet and dry episodes alternating over decadal to centennial timescales, punctuated by abrupt transitions reflecting changes in atmospheric circulation (Macklin et al., 1995; Benito et al., 2003a,b; Macklin and Woodward, 2009). To date, five types of sedimentary flood record have been studied for the Mediterranean: (1) overbank floodplain deposits (Zielhofer and Faust, 2008), (2) flood-basin environments (Sancho et al., 2008), (3) river-channel gravels (Schulte, 2002), (4) mountain-torrent deposits (i.e., debris flows and boulder berms) (Maas and Macklin, 2002); and (5) slack water flood sediments (Benito et al., 2003a). Alluvial valley floor cut-and-fill sequences, where river channel (3), floodplain (1), and flood-basin (2) deposits are most often preserved, tend to record changing discharge-sediment load relationships over longer periods (decades to centuries). By contrast, bedrock systems, where slack water (5) and boulder berm (4) deposits are most commonly found, can resolve individual flood events, sometimes on annual to decadal scales (Maas and Macklin, 2002; Thorndycraft and Benito, 2006).

More recent fluvial research in the Mediterranean has focused on extending and increasing the resolution of flood series across both time and space. Flood patterns are of interest primarily as indicators of changing atmospheric circulation patterns, modulated in turn by climate variability (Maas and Macklin, 2002; Macklin et al., 2006; Thorndycraft and Benito, 2006; Macklin et al., 2010). Both site-based flood chronologies (Benito et al., 2003a; Benvenuti et al., 2006) and regionally aggregated flood histories (Arnaud-Fassetta et al., 2010) have been incorporated into large radiocarbon-dated fluvial databases; meta-analysis has yielded increasingly higherresolution chronological frameworks. However, regional coverage remains uneven. Here, we focus on regions where flood chronologies are relatively well understood, including Spain, France, and Italy for the western Mediterranean; Tunisia; and Turkey, Greece, and Israel for the eastern Mediterranean. Following the approach pioneered by Macklin and Lewin (2003), systematic and probability-based analysis has been applied to radiocarbon-dated fluvial deposits from a growing number of Mediterranean regions, facilitated by the analysis of different subsets of radiocarbon dates and the classification of flood chronologies by depositional environment and drainage basin physiography (Macklin et al., 2006; Thorndycraft and Benito, 2006;

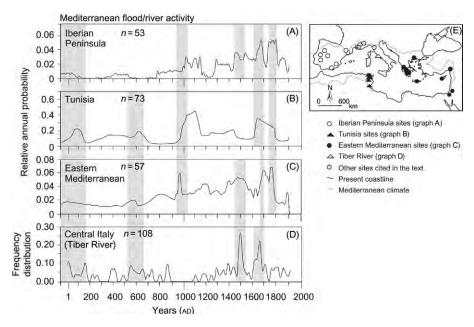


Figure 2.8 Periods of enhanced flood/fluvial activity (vertical gray bars) with distribution of region-wide flood periods identified in the second, sixth to seventh, tenth, late fifteenth, and late eighteenthh centuries. (A) Cumulative probability density (CPD) plot resulting from summed distributions of calibrated radiocarbon dates collected from slack water flood deposits in the Iberian Peninsula (Thorndycraft and Benito, 2006; Benito et al., 2008). CPD plot provides a best estimate for the temporal distribution of the radiocarbon dates entered into the calculation, with peaks being interpreted as an increase in flooding (Macklin et al., 2006); (B) CDP plot of radiocarbon samples from Tunisian floodplain sequences (Zielhofer and Faust, 2008); (C) CDP plot of radiocarbon samples (n = 25) and optically stimulated luminescence (n = 32) from eastern Mediterranean alluvial sequences based on bibliographic sources; (D) temporal distribution of the Tiber river annual flood series as recorded in documentary archives, filtered using a Hamming–Tukey filter (after Camuffo and Enzi, 1995); (E) location of rivers used in the CDP plots and/or described in the text.

Macklin and Woodward, 2009). We review the results of these analyses region by region, so as to evaluate changes in the spatial and temporal distribution of floods in the Mediterranean as a whole over the last 2k years.

For the Iberian Peninsula, written documents and sedimentary archives have yielded evidence for flood variability going back a millennium. The sedimentary record reveals increased flood frequency and magnitude at 1000–1150, 1430–1700, and 1730–1800 cal AD (Figure 2.8), though the chronological resolution possible from radiocarbon dating is relatively poor for the last 300 years (Benito et al., 2008). For Iberian Atlantic rivers, written documentary records also note a period of increased flooding, associated with unusually wet winters, between AD 1000 and 1200 (Benito et al., 2003b). The largest peak flood discharges since AD 1500 (Benito et al., 2003b, 2008) occurred when the North Atlantic Oscillation during the winter months was in its negative phase, as reconstructed by Luterbacher et al. (2002).

For Iberian Mediterranean rivers, documentary sources indicate that the most severe floods occurred during AD 1580–1620 and AD 1840–1870 (Barriendos and Martín Vide, 1998; Llasat et al., 2005). The period AD 1760–1800 was also noteworthy for its strong climatic variability, bringing both significant floods and major droughts (Barriendos and Llasat, 2003). The lack of slack water deposits between AD 1200 and 1400 suggests that this was a period when large floods were particularly infrequent, as the documentary record also indicates, in its only clear correlation with sediment archive evidence (Benito et al., 2003b). However, this period saw one of the main phases of historical floodplain aggradation of Iberian rivers (Vita-Finzi, 1969; Butzer et al., 1985); this has been interpreted as a result of changing land use, rather than climate (Butzer, 1980). This high medieval phase of accelerated alluviation is ubiquitous for Spanish rivers and was great enough that it commonly resulted in the burial of irrigation structures (Butzer et al., 1985).

Flooding in the Mediterranean rivers of southern France has been studied as far back as 100 BC. Three alternating flow regimes characterize these rivers: flood dominated (i.e., large floods and high mean discharge), drought dominated (i.e., large floods absent and low mean discharge), and irregular (i.e., major floods combined with low mean discharge) (Arnaud-Fassetta and Landuré, 2003). Flooddominated regimes, recorded by channel avulsion and fluvial metamorphosis, characterized the periods 100 BC to AD 200, AD 450-700, and AD 1350-1850, corresponding to the LIA (Arnaud-Fassetta et al., 2010). The Durance River (Jorda and Provansal, 1996; Jorda et al., 2002), South Alpine rivers (Miramont et al., 1999), and middle Rhône and pre-Alpine rivers all experienced the same periods of increased fluvial activity (Berger, 2003). The period between 100 BC and AD 200 was also one of higher river-channel and floodplain sedimentation rates (Arnaud-Fassetta, 2002; Arnaud-Fassetta and Landuré, 2003). Several large floods occurred within a predominantly wet period (Provansal et al., 1999). Human activity and land-use change likely amplified this first- and second-century aggradation phase in the Rhone catchment (Salvador et al., 2002; Berger, 2003). In the Durance River, increased flood frequency, the result of greater spring and winter rainfall, was recorded at AD 1550-1610 and 1750-1810, with four to five floods per decade for each of these periods (Guilbert, 1994). Periods of frequent flooding in French Mediterranean rivers, at 850-1050 and 1400-1850 cal AD, partly coincide with those recorded in the Spanish catchments at these times.

Varied records reveal both individual major floods and broader patterns of change in flood frequency, for rivers in western Italy going back to the first centuries CE. A detailed investigation of the alluvial stratigraphy of the Arno and Serchio rivers in western Tuscany, Italy, reported the discovery of at least 16 well-preserved Roman ships, most probably destroyed by flows generated by levee crevassing of the Arno River (Benvenuti et al., 2006; Mariotti-Lippi et al., 2007). Radiocarbon dating of these shipwrecks and other archaeological wood remains demonstrated major flooding at AD 150, 375, 500–700, and 900. Similar periods of flooding on the Tiber are also recorded in documentary sources (Camuffo and Enzi, 1995; Figure 2.8), with the exception of the episode around AD 375 (Camuffo and Enzi, 1995). Over the last 1k years, floods in the Tiber River were particularly frequent at AD 1400–1500 and

Spain	France	Tunisia	Italy	Eastern Mediterranean
AD 1730–1800 AD 1430–1700	ad 1400–1850	ad 1625–1800	ad 1400–1700	AD 1675–1775 AD 1350–1550 AD 1200
AD 1000–1150	ad 850–1050 ad 450–700	AD 975–1150 AD 625	AD 900 AD 500–700 AD 375	ad 950 ad 575
	ad 1–200	ad 150	ad 150	

Table 2.2 Major Periods of Flooding in the Mediterranean Region over the Last 2000 Years

1600–1700 (Camuffo and Enzi, 1995). The periods AD 1000–1400, 1500–1600, and 1700 onward show low flood frequencies.

While evidence of flood activity is almost absent for North Africa, one study using radiocarbon dating of floodplain deposits in central Tunisia has identified periods of increased flood activity at AD 150, 625, 975–1150, and 1625–1800 (Zielhofer and Faust, 2008; Figure 2.8).

For the eastern Mediterranean, sediment data from Greece, Turkey, and Israel cover the last 1.5k years. A similar picture emerges from numerous studies of sites on the Greek mainland (Fuchs and Lang, 2001; Koukouvelas et al., 2001; Fuchs and Wagner, 2003, 2005; Jing and Rapp, 2003; Lespez, 2003; Pavlides et al., 2004; Pope and Wilkinson, 2006) and islands (Maas, 1998; Maas et al., 1998; Deckers, 2005; Zacharias et al., 2009; Macklin et al., 2010); in Turkey (Beach and Luzzadder-Beach, 2008; Casana, 2008); and in Israel (Goldberg, 1984; Greenbaum et al., 2000). For each of these regions, periods of significant flooding are recorded at AD 575, 950, 1200, 1350–1550, and 1675–1775 (Figure 2.8).

Table 2.2 lists major flooding periods in the Mediterranean over the last 2k years. Taking the Mediterranean as a whole, periods of region-wide flooding can be identified ca. AD 100–200, 500–700, 900–1000, 1450–1500, and 1750–1800, which all coincide with relatively wet and cold climatic conditions. Conversely, periods of very low flood frequency in the Mediterranean begin ca. AD 200, 675, 910, 1225, 1600, and 1825. The relationship between recent climate change and flooding in the Mediterranean is difficult to evaluate because of extensive human modification of floodplains and widespread river regulation structure, particularly over the last 100 years. Nevertheless, it does appear that more frequent and severe floods were recorded in the late fifteenth and late eighteenth century than in the twentieth century (Sheffer et al., 2008). Mediterranean steepland catchments, less affected by human activity, experienced a significant reduction in both the frequency and magnitude of major floods in the second half of the twentieth century: this reduction may be more readily attributable to reduced precipitation and broader climate change (Maas and Macklin, 2002; Macklin et al., 2010).

Coastal populations are exposed to frequent and intense storm events, the human and socioeconomic impacts of which—whether infrastructure damage and

its associated economic effects or human mortality—cannot be underestimated. In recent years, interest in past histories of major storm events has increased, leading to the emergence of the field of paleotempestology. The brief time span covered by instrumental records has motivated researchers to extend storm records further into the past by developing methods to study sediment archives reflecting past storms and their frequency, intensity, and effects; to correlate these archives with documentary records; and to investigate both the physical mechanisms at work and their links to climate variability and, potentially, to global warming. Relevant sediment archives record storms preceding the period covered by instrumental data, and contribute to understanding their patterns of occurrence. But even more important, they shed light on the vulnerability of low-lying coastal regions, and provide a basis for risk assessment—both crucial issues in the context of future predictions, given the increasing human populations in the coastal Mediterranean.

In particular, coastal lagoons preserve storm-induced overwash deposits, which potentially represent high-quality proxies for paleostorm activity. During the past decade, investigation of backbarrier sediments has yielded reconstructions of the long history of storm events, allowing exploration of the links between climate variability and the frequency and intensity of these extreme events on longer timescales. Strong winds can cause the breaching of lagoon sand bars, so that marine flooding carries coarse-grained material containing shell and shell fragments into the lagoon. Identification of such events relies on geochemical and biological indicators in the overwashed deposits, and cross-validation with textual sources (Sabatier et al., 2008, 2012; Woodruff et al., 2008; Dezileau et al., 2011). Current methods involve a multiproxy approach, integrating sedimentary textures, microfossils, sedimentary organic elemental ratios, and stable isotopes to diagnose storm deposits. Among biostratigraphic indicators, marine organisms or microfossils (such as coccolithophorids, diatoms, and foraminiferas) transported onshore and deposited in the backbarrier are used to detect depositional storm layers. These can be further characterized by the C:N ratios and $\delta^{\hat{1}3}$ C of their organic matter content, both easily measured in these sediments, since sudden influxes of marine organic matter result in heavier δ^{13} C and lower C:N ratios. Based on geo- and bio-indicators in sediment cores, Dezileau et al. (2011) have shown increased paleostorm frequency in the Languedoc region of southern France during the late LIA. A 7000 year high-resolution record of paleostorm events along the French Mediterranean coast over established from a lagoonal sediment core in the Gulf of Lions indicates periods of increased storm activity at 400 -50 cal yr BP (within the Little Ice Age) and low storm activity within the Medieval Climate Anomaly (1150 -650 cal yr BP). Future investigations should target lagoons in other Mediterranean regions, especially those whose shoreline orientation differs so as to allow a variety of conditions with regard to storm exposure to be reflected, and thus to document different wind/climatic regimes.

2.7 Lake Sediments from the Mediterranean

Mediterranean lakes record past changes in climate and water balance via a range of proxy indicators preserved in their sediments. A fundamental distinction is between

open and closed lakes—that is, those with and without surface outflow. In climatically wetter regions of the Mediterranean basin, most lakes have a positive water balance and they discharge solutes via outflow (see also Section 2.6), so that their waters remain fresh. However, in some high mountain regions, such as the Pyrenees, hydrologically open alpine lake systems have been sensitive to temperature variations both directly (e.g., ice cover) and indirectly (e.g., tree-line elevation) (Pla and Catalan, 2005). By contrast, lakes in drier Mediterranean regions lose water mainly through evaporation from the lake surface and their waters may become saline (Roberts and Reed, 2009). An important attribute of these closed (i.e., nonoutlet) lakes is that they respond dynamically to changes in water balance by adjusting their volume and surface area. At times of negative water balance, the area of a closed lake shrinks, water levels fall, and salinity increases, while the opposite occurs at times of positive water balance. Water levels thus change constantly in these endorheic lakes in response to fluctuations in climate, particularly in precipitation. Crater lakes and other "simple" closed water bodies, as well as some karstic systems, can therefore act as giant rain gauges, whose water level and/or salinity variations reflect past periods of drought and flood. Hence, closed lakes are of particular value in reconstructing regional hydroclimatic changes.

There are several ways in which past changes in the water balance of Mediterranean lakes have been recorded in their sedimentary and geomorphological records. Past water-level fluctuations can be reconstructed via dated lake marginal depositional facies, such as shoreline terraces and carbonate platforms (Magny, 2006), and by changes in the planktic:benthonic ratio of diatoms and other biological indicators (Barker et al., 1994). Shifts in lake-water salinity are preserved in proxies, both chemical (e.g., Sr:Ca ratio) and biological (e.g., ostracod assemblages). In the case of diatoms, past changes in lake salinity have been quantified via transfer functions that model statistically the relationship between modern water chemistry and species assemblages, as developed for Spanish lakes by Reed (1998). An especially useful technique for reconstructing lake-water balance over a hierarchy of timescales is oxygen isotope analysis. Freshwater lakes with a short residence time have an oxygen isotopic composition similar to that of incoming precipitation, while those with a longer residence time and large evaporative losses have increasingly positive δ^{18} O values. Lake δ^{18} O values can be sensitive to regional water-balance changes even in freshwater systems in the Mediterranean, so long as hydrological losses occur mainly through evaporation rather than surface outflow (Roberts et al., 2008). Stable isotopic signatures are preserved in lake sedimentary records as authigenic calcite-aragonite crystals or in the shells of mollusks and ostracods.

Both intrinsic features of lake records, and the types of paleolimnological research most common in the Mediterranean to date, mean that these records are of value primarily in reconstructing fluctuations in climate over multidecadal and longer timescales (Fritz, 2008), though some—which will be the focus of this discussion—do provide subdecadal resolution, and therefore can yield insight into higher-frequency climate variability. Further, paleolimnological studies of Mediterranean lakes have usually involved Holocene or longer timescales (see Abrantes et al., in this book); relatively few have focused specifically on the last 2k years. Most published lake-sediment records are thus often of limited value

for reconstructing late-Holocene climatic fluctuations. First, given the long timescales targeted, sampling intervals for most lake cores are no better than centennial, so that they can detect only long-term, multicentury climate trends. Physical mixing of sediments in shallow lakes compounds the problem, leading to a smoothed climate signal. Second, dating control for the past two millennia is often very poor and frequently compounded by recent wetland desiccation or drainage, so that the uppermost (i.e., most recent) part of the sedimentary record is missing or perturbed. Third, human impact during the late Holocene has frequently been significant enough to overlay any climatic signal: for example, when inwashed detrital carbonate compromises the integrity of δ^{18} O measurements on nonbiogenic materials (Leng et al., 2010) or in cases in which drainage and water consumption for irrigation have led directly to decreased lake levels. Deforestation, too, has altered the hydrology of many catchments (see Section 2.6), increasing runoff rates and potentially raising lake-water levels. For these reasons, we focus here on the limited number of Mediterranean lakes with well-resolved late-Holocene climate records, supplementing them where appropriate with information based on more ubiquitous lowerresolution lake sequences. A compilation of lake records discussed in this section is presented in Figure 2.10.

2.7.1 Late-Holocene Climate Records from Eastern Mediterranean Lake Sediments

Stable isotopes, paleosalinity changes inferred from biological and geochemical indicators, and other proxy-climate data from lakes suggest more favorable waterbalance conditions during the early to mid-Holocene in the East Mediterranean (Roberts et al., 2008). The "modern" range of climate appears to have been established during the past four millennia. In the eastern Mediterranean, Nar Crater Lake in Turkey has one of the best-resolved late-Holocene climate records. Its continuously varved sediments provide a well-dated proxy-climate sequence for the last 1720 years, with decadal or better time resolution (Jones et al., 2006; Woodbridge and Roberts, 2011). δ¹⁸O measurements on authigenic carbonates provide a record of changes in regional water balance, and mass-balance modeling has been used to calibrate these isotope data climatically (Jones et al., 2005). $\delta^{18}O$ data show more positive values, inferred to indicate drier climatic conditions, from AD 300 to 500 and again from AD 1400 to 1960, with more negative isotopic values, and a wetter climate, between AD 560-750, 1000-1400, and 1960-2000 (Figure 2.10). Diatom evidence for high lake salinities ca. AD 400-500 (Woodbridge and Roberts, 2011) appears to confirm that this was a period of extended drought in central Anatolia. The Nar sequence provides a basis for comparison with lower-resolution lake isotope records from the eastern Mediterranean; the record from Lake Van, in eastern Turkey (Wick et al., 2003), may be especially useful, because it is also varved and unaffected by sediment mixing/smoothing. Van is the largest lake by volume in the entire circum-Mediterranean region, and the world's biggest soda lake. In order to facilitate comparison, standard normalized data are shown along with the 100-year mean values for Nar. Figure 2.9 also includes δ^{18} O results on ostracods from the Greek lake at

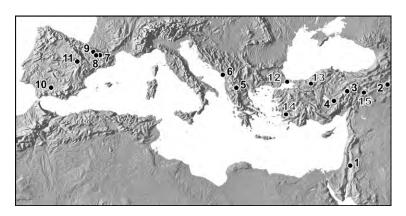


Figure 2.9 Lake records discussed in text and partly shown in Figure 2.10. 1. Dead Sea, 2. Van, 3. Tecer, 4. Nar, 5. Ioannina, 6. Skhodra, 7. Redó, 8. Montcortès, 9. Estanya, 10. Zoñar, 11. Taravilla, 12. Kucukcekmece Lagoon (Istanbul), 13. Yenicaga Lake (Bolu), 14. Bafa Lake (Aydin-Mugla), 15. Hazar Lake (Elazig).

Ioannina (Frogley et al., 2001) and freshwater phases at Tecer Lake in central Turkey inferred from sedimentological and mineralogical analyses (Kuzucuoğlu et al., 2011). These lake records show similar overall trends for the last 2k years, with generally drier hydroclimatic conditions between AD 1400 and the twentieth century, a wetter phase during the period AD 950–1350, and a marked dry-to-wet climatic transition between AD 400 and 600. The result of multiproxy data (XRF, MSCL, TOC/TIC, d¹8O- d¹3C) from Bafa Lake, Kucukcekmece Lagoon and Yenicaga Lake sediment cores, wet conditions are observed between ca AD 750-1350 and AD 1700-1880 and dry conditions are found ca AD 250-750, AD 1350-1700 and AD 1880-1950 (Akcer-On, 2011). The LIA Phase I (~1880-1700 AD) was wet. The LIA Phase II (1350–1700 AD) was rather dry in these regions. Between 750-1350 AD wet conditions occurred in the region.

Further southeast, the Dead Sea is a >300 m deep, hypersaline terminal lake lying below sea level in the Jordan Rift Valley of the Middle East. The best direct evidence of late-Holocene lake-level fluctuations derives from a sequence of well-dated paleoshorelines (Bookman et al., 2004) and marginal facies (Heim et al., 1997; Neumann et al., 2007). This provides a semicontinuous record of lake high-stands, with low lake-level stages largely based on inference—for example, based on the presence of unconformities in some sequences at AD 250, ~AD 600–1000, and AD 1400. The rapid fall in the Dead Sea water level during the twentieth and twenty-first centuries is linked to increasing abstraction of water from the river Jordan rather than to climate change, and it has led to desiccation of the shallow southern basin of the Dead Sea. The reconstructed late-Holocene lake-level curve (Figure 2.10) shows high water levels around 2k years BP, and again during the nineteenth century, with minimum water levels around AD 800–1000.

Comparisons between the Dead Sea records and those from Nar (Figure 2.10), Van, and Ioannina shows generally good agreement for the period between ~AD 800 and 1750,

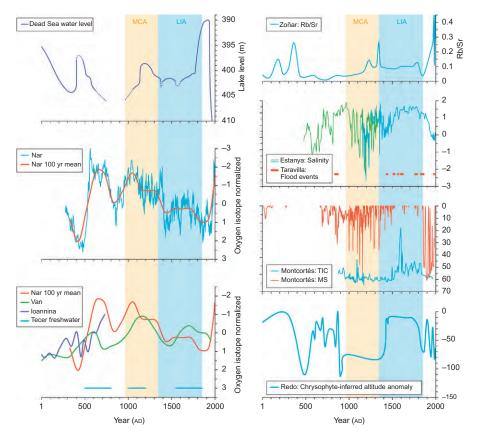


Figure 2.10 Comparative proxy-climate data from key lake records (left, eastern Mediterranean; right, Iberia). For sources see text. Redo shows inferred cold-warm shifts (colder upwards), all other graphs show high lake levels and lower lake salinities (=wet conditions) upwards, and low levels and higher salinities (=drought) downwards. Note that some of these lakes show human impact on lake hydrology and sedimentation during the twentieth century AD. For Montcortès, MS = magnetic susceptibility and TIC = total inorganic carbon.

indicating generally wetter climatic conditions around AD 1200 and somewhat drier conditions later on. This agrees with the overall picture for the eastern Mediterranean area that emerges from paleoflood studies, as synthesized in Section 2.6. On the other hand, the late-nineteenth-century high water-level stage in the Dead Sea has no equivalent in isotope records from the lakes in the northeastern Mediterranean, and the pattern of inferred lake-water balance changes during the first millennium AD appears to be somewhat different in the two data sets. These offsets may be explained by dating uncertainty, but alternatively, the climate histories of the southern Levant and Greece–Anatolia may have differed during parts of the last 2k years. Despite their geographical proximity, the northern and southern sectors of the eastern Mediterranean do not show

a good correlation in interannual precipitation variability during the period of instrumental records. Some areas of Turkey, for example, show a weak positive correlation between precipitation and the North Atlantic Oscillation (NAO) Index, while the southern Levant shows a negative correlation with the NAO Index (Xoplaki, 2002; Oldfield and Thompson, 2004; cf. Black 2011). In addition, it should be borne in mind that as an amplifier lake in a semi-arid region, the Dead Sea is highly sensitive to land-cover changes in its large drainage basin, which could have altered runoff coefficients and catchment hydrology. Pollen and other records show that significant land-use changes have taken place during the last 2k years (Neumann et al., 2007), and these may have altered the volume of runoff entering the Dead Sea.

Most current lake-sediment records from Italy and the Balkans do not have sufficient stratigraphic resolution to provide detailed histories of climate during the last 2k years, although $\delta^{18}O$ data from Shkodra/Scutari (Albania/Montenegro) indicate the existence of a period of wetter climate in Roman times (Zanchetta et al., 2012).

2.7.2 The Western Mediterranean: Late-Holocene Climate Records from Iberian Lakes

In the Iberian Peninsula, several lake reconstructions based on geochemical and biological analyses have centennial or better resolution for the last 2k years. At high elevations in the Pyrenees, a chrysophyte transfer function applied to 70 m deep glacial Lake Redó (Pla and Catalan, 2005) has provided a temperature reconstruction that shows that the warmest Holocene winters occurred at 2.7-2.4k years BP, around AD 450 and at the start of the MCA ~AD 900. Winters were coldest during the LIA but also in the period AD 1050-1175. In southern Spain, the karstic, 15 m-deep Zoñar Lake (Córdoba province) (Martín Puertas et al., 2008, 2010) contains a varved interval deposited during the Iberian-Roman ages (2.5-1.6k years BP, 550 BC-AD 350). This is the most humid period during the last 4k years in southern Spain, although it includes an arid interval from 190 BC-AD 150. Pollen and sedimentological data indicate another arid period between AD 700 and 1400 and two humid periods, between AD 1200 and 1400 and around AD 1600, of lower intensity than during the Roman Empire. None of the available records in northern Spain shows such a large hydrological response during Roman times as at Zoñar, but they present similarly coherent patterns during the last 2k years. In Estanya Lake (Morellón et al., 2012), a brackish, karstic, 20 m-deep lake in the Pre-Pyrenean range, shallow lake levels and saline conditions predominated during high medieval times (AD 1150-1300), and generally higher water levels and more diluted waters from AD 1300 to 1850, although this period shows a complex pattern of wet and arid intervals. Maximum lake levels occurred during the nineteenth century, coinciding with higher population and agricultural expansion in the area. Declining lake levels during the twentieth century are associated with warmer climatic conditions and also a decrease in human impact. In the nearby meromictic, karstic, 30 m-deep Montcortès Lake (Corella et al., 2011), increased carbonate production and lower clastic input occurred during wetter periods of the Roman Period and from AD 1400 to 1770, while higher clastic input occurred during the more arid period AD 690-1460. However, a strong human impact partly obscures the climate signal during the last part of the LIA (Rull et al., 2011), and increased clastic input from AD 1770 to 1950 was likely triggered by increased human occupation. In the Iberian Range, the Taravilla lake sequence (Guadalajara province) reflects changes in the intensity of paleofloods (Moreno et al., 2008), coherent with fluvial activity reconstructions in the Tagus River (Benito et al., 2003b; see also Section 2.6). The lake sequence contains minimal extreme flood events during high medieval times and an increase since the fourteenth century not related to deforestation or increased human impact as shown by pollen analyses. In La Cruz Lake (Cuenca province) (Juliá et al., 1998), lower lake levels occurred during the ninth to eleventh centuries, indicative of drier conditions, and the development of meromictic conditions for later centuries is related to the synergetic effects of colder temperatures and higher lake levels, suggesting wetter conditions. Regional climate variability between northern and southern Iberia may explain some of the differences in lake responses during the last 2k years, but the different sensitivities of the lake systems must also be taken into account. Particularly, the stronger humid signal during Roman times in the south is less intense in the Iberian Range and the Pyrenees and may reflect a more southern location of the winter storm tracks during this period. However, warmer temperatures, lower lake levels, and higher salinities are reconstructed from all records from the ninth to thirteenth centuries (indicative of a drier climate) and generally colder and more humid conditions during the fourteenth to the nineteenth centuries.

The two western Mediterranean proxy-climate records from Montcortès and Estanya show a pattern of change that is almost the mirror image of that from Nar Lake in the eastern Mediterranean since ~AD 750 (Figure 2.10). These and other lake sequences indicate that northern Spain was dry during the MCA (Moreno et al., 2012) and wet during most of the LIA, whereas evidence from central Turkey (Nar Lake) showed a reverse pattern. Northern Iberia is located geographically close the strongest precipitation anomalies linked to the NAO dynamics, with wet years associated with anomalous high pressure dominance over northern Europe and negative NAO conditions. It therefore seems likely that during the LIA, the western Mediterranean experienced more frequent negative NAO Index states (Luterbacher et al., 1999, 2002; Cook et al., 2002; Rodrigo et al., 2001) and a persistent positive NAO state during the MCA (Trouet et al., 2009). However, other teleconnection patterns, including the eastern Atlantic/western Russia (EA/WRUS) and POL patterns (Xoplaki, 2002; Xoplaki et al., 2004), are relevant as well. By contrast, and possibly linked to the Mediterranean climate seesaw, parts of the eastern Mediterranean experienced an opposite precipitation regime, with reduced winter-season precipitation and enhanced summer drought (see Roberts et al., 2012, for further discussion). The pattern for the period before AD 1000 is less clear. Dermody et al. (2012) present a reconstruction of the change in climatic humidity around the Mediterranean between 3000 -1000 yr BP. They use a range of proxy archives as discussed here and model simulations and demonstrate that climate during this period was typified by a millennial-scale seesaw in climatic humidity between Spain and Israel on one side and the Central Mediterranean and Turkey on the other. This is in agreement with Roberts et al. (2012) for the past millennium and Xoplaki et al. (2004) for the last century.

Future challenges for lake-sediment—based reconstruction of climate change during the last 2k years include transforming the sedimentary proxy data into specific and quantitative hydroclimatic parameters (e.g., drought indices) and extrapolating from point-based, site-specific records to area-based reconstructions of regional climate. Calibration of sedimentological, geochemical, and biological proxies to instrumental data would require specific monitoring of the lake systems for longer periods. There is also need for improved geographical coverage of high-resolution late-Holocene lake records. Finally, we also need to improve the chronologies to achieve robust annual to decadal climate reconstructions.

2.8 Corals and Lower-Resolution Marine Proxies from the Mediterranean

2.8.1 Tropical Corals

Annually banded reef corals from the northern Red Sea provide a high-resolution archive of past climate variations at the southeastern rim of the Mediterranean basin (Felis and Rimbu, 2010, and references therein). In contrast to the Mediterranean Sea, warm-water coral reefs are well developed in the northern Red Sea, where winter seasurface temperatures (SSTs) are well above 20°C. Subseasonally resolved records of isotopic and elemental tracers derived from the carbonate skeletons of massive Porites colonies robustly document seasonality and interannual to decadal climate variability (Felis et al., 2000, 2004; Rimbu et al., 2001). In contrast to seasonal timescales, during which coral $\delta^{18}O$ is dominated by the annual SST cycle, on interannual and longer timescales, the $\delta^{18}O$ signal in northern Red Sea corals reflects variations in both temperature and $\delta^{18}O_{seawater}$ (Felis et al., 2000). Corals only live for a few centuries (Felis and Pätzold, 2003). Well-preserved fossil corals, however, can be accurately dated using the radiocarbon or U-series method and provide subseasonally resolved proxy records of climate for time windows of several decades up to a century or more. These coral-based snapshots of past climate variability represent floating chronologies, but with accurate internal age models, and are therefore well suited to study past changes in seasonality and interannual to decadal climate variability in the eastern Mediterranean/Middle East region (Felis et al., 2004). The bimonthly resolved coral δ^{18} O records documenting SST and surface evaporation in the northern Red Sea reveal the prominent role of the Arctic Oscillation/North Atlantic Oscillation (AO/NAO) in controlling eastern Mediterranean/Middle East temperature, precipitation, and evaporation on seasonal and interannual to decadal timescales, most pronounced during winter. The winter coral δ^{18} O record explains 29% of the variance in the instrumental AO Index (January-March) during the period AD 1940-1994 (Felis et al., 2004; Felis and Rimbu, 2010). An important outcome of the paleoclimatic work on northern Red Sea coral δ^{18} O records is the observation of precipitation anomalies of opposite signs between the northeastern Mediterranean region and the southeastern rim of the Mediterranean Sea on interannual to decadal timescales (Felis et al., 2000; Rimbu et al., 2006; Felis and Rimbu, 2010), which was also noted by others (Cullen

and deMenocal, 2000; Xoplaki et al., 2004). Such a spatial pattern complicates the reconstruction of past rainfall variability in the Levant, which is the transition zone between positive and negative rainfall anomalies (Felis and Rimbu, 2010).

2.8.2 Temperate Corals: Cladocora caespitosa

Although the typical tropical corals, such as Porites, are at present not inhabiting the Mediterranean Sea, other colonial species are thriving in this basin, with the temperate coral Cladocora caespitosa being the major carbonate producer. Previous geochemical results obtained from this coral have revealed that C. caespitosa can serve as a monthly resolved environmental archive of the photic zone, between depths of 5 and 40 m, extending the instrumental climate data back in time (Silenzi et al., 2005; Montagna et al., 2007; for an extensive review, refer to Montagna et al., 2008). However, further geochemical investigations demonstrated that the coral physiology plays a significant role in controlling the elemental uptake within the coral skeleton (Montagna et al., 2009). Based on these findings, Montagna et al. (2009) explored the possibility of using the coral Li:Mg ratio as a new paleotemperature proxy. This ratio shows a negative and highly significant correlation with the ambient water temperature, suggesting a pure temperature control, independent of the coral physiology and with an overall precision of ±0.8°C. Two long-lived C. caespitosa samples collected from Bonassola (northern Tyrrhenian Sea) and Ustica (southern Tyrrhenian Sea) at depths of ~30 and 40 m, respectively, are currently being investigated with the aim of quantifying the SST evolution for the past ~100 years at monthly/fortnightly resolution. In addition, the colony from Ustica will be analyzed for B isotopes at 5-year resolution to reconstruct the variation in seawater pH for the past century, an important source of information for properly evaluating the natural versus the anthropogenic forcing and the current status of ocean acidification. Unfortunately, living colonies of C. caespitosa older than 50-80 years and fossil samples of Holocene age are extremely rare, and so far they have been found only in Bonassola and Ustica (Figure 2.11), strongly limiting the use of this coral species as a paleoclimate archive for the last 2k years.

2.8.3 Deep-Water Corals: Desmophyllum dianthus, Lophelia pertusa, Madrepora oculata, Caryophyllia smithii

Deep-water corals are a spectacular and widespread component of the ocean biota. Their aragonitic exoskeleton incorporates trace elements and radiogenic and stable isotopes as a function of seawater temperature, nutrient content, and ambient seawater neodymium composition (Montagna et al., 2006; Rüggeberg et al., 2008; van de Flierdt et al., 2010). Being precisely datable through U/Th and radiocarbon, and having substantial fossil records in the Mediterranean Sea (McCulloch et al., 2010), the deep-water corals represent good candidates to provide multicentury, subannual resolution records of the most important physical and chemical marine parameters, including seawater temperature, nutrient content, pH, and variations in the water-mass circulation. Montagna et al. (2006) developed for the first time a direct

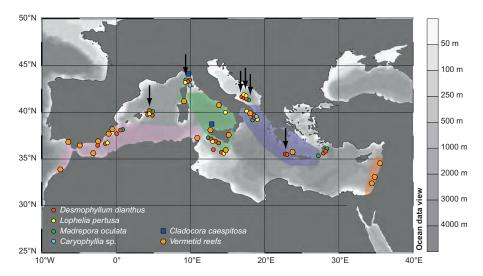


Figure 2.11 Sampling locations of the Mediterranean corals and Vermetid reefs discussed in the text. U-series dating indicates that deep-water corals have thrived in the Mediterranean for over 480,000 years, especially during cool interstadial periods. The Younger Dryas (12,900 to 11,700 years BP) was a period of prolific growth in the Mediterranean Sea, followed by the last 2000 years of almost continuous growth (McCulloch et al., 2010). Trace elements, stable and radiogenic isotopes will be analyzed in shallow- and deep-water corals to reconstruct changes in surface, intermediate and bathyal temperature, pH, and water mass circulation. Arrows show deep-water coral samples with an age younger than 2000 years. The colored areas represent the regional distributions of the four main clades of the vermetid *Dendropoma petraeum* as reported in Calvo et al. (2009) (see text for details).

method to reconstruct seawater paleophosphorus concentration by analyzing the P/ Ca encoded in the skeletal aragonite of the deep-water coral species Desmophyllum dianthus and comparing those values with the corresponding seawater dissolved inorganic phosphorus (DIP) concentration (Montagna et al., 2006). Although limited by the presence of traces of hydroxylapatite in fossil corals (Mason et al., 2011), this proxy still represents the only direct method available so far to obtain information on the paleophosphate content of individual water masses and to reconstruct the past ocean productivity. At present, new geochemical proxies are being developed in the Mediterranean deep-water corals, specifically neodymium (Nd) and boron (B) isotopes (Montagna et al., 2010a). The Nd isotopes (expressed as $\epsilon_{Nd} = [(^{143}Nd/^{144}Nd)_{sample}/(^{143}Nd/^{144}Nd)_{reference} - 1] \times 10^4) \text{ preserved in coral skel-}$ eton serves as a proxy to trace variation in water-mass composition and water-mass mixing (van de Flierdt et al., 2010). This can open new perspectives to quantify the water dynamics of the Mediterranean Sea and the exchanges between the eastern and the western basin. Several living specimens of the deep-water coral D. dianthus, Lophelia pertusa, and Madrepora oculata were retrieved from the Strait of Sicily and the southern Adriatic Sea at different water depths and analyzed for Nd isotopes, together with the surrounding seawater. The ϵ_{Nd} of the deep-water corals match the ambient seawater, proving that the Mediterranean corals can reliably reconstruct the water-mass circulation (Montagna et al., 2010b). The B isotopes extracted from coral aragonite have the potential to reconstruct the seawater pH evolution with a precision better than $\pm 0.02\,\mathrm{pH}$ units (Wei et al., 2009). Montagna et al. (unpublished data) have analyzed the B isotopes on a suite of Mediterranean corals (*D. dianthus*, *L. pertusa*, and *M. oculata*). The results, together with the B isotope data obtained on *C. caespitosa* (Trotter et al., 2011), support the evidence that the B-isotopic composition of these coral species is pH-dependent and open new perspectives in reconstructing the paleo-pH evolution of the Mediterranean Sea (Montagna et al., unpublished data).

2.8.4 Low-Resolution Marine Proxies

Sediment Cores

A study combining SST reconstructions from marine sediment cores derived by the alkenone method revealed a trend toward warmer conditions since the early Holocene in the eastern Mediterranean Sea, whereas a trend toward cooler conditions was detected in the western Mediterranean (Rimbu et al., 2003). The age model of these alkenone records is usually based on radiocarbon dating and the average temporal resolution is typically multicentennial to centennial. However, an alkenone-based reconstruction of winter SSTs with a resolution of about 4 years was generated from sediments south of Italy, covering the period 1305-1979 (Versteegh et al., 2007). The reconstruction was dated by using radiometric and tephra analysis methods and suggests a centennial-scale solar forcing of central Mediterranean winter SSTs since 1420 (Versteegh et al., 2007). A 2200-year-long record based on foraminiferal $\delta^{18}O$ has been obtained by Taricco et al. (2009) along the Gulf of Taranto in the Central Mediterranean Sea, very close to the site studied by Versteegh et al. (2007). Based on the comparison with the alkenone reconstruction by Versteegh et al., they showed that the long-term trend and the 200-year oscillation in the $\delta^{18}O$ record are temperature-driven. The record reveals a minimum in $\delta^{18}O$ at the Medieval Optimum (ca. AD 1000) and a maximum at the LIA (AD 1600-1800), followed by a steep variation since the beginning of the Industrial Era. Multiproxy records derived from sediments of the southeastern Mediterranean Sea (Schilman et al., 2001) and the Adriatic Sea (Piva et al., 2008) reveal complex paleo-oceanographic changes during the late Holocene, with pronounced anomalies during the Medieval Warm Period (MWP) (ca. AD 1150) and the LIA (ca. AD 1730).

Vermetids

Vermetid reefs can serve as archives to reconstruct the SST variability and the sealevel changes. The thermophile and sessile marine gastropods belonging to the Vermetidae family form extensive reefs in the intertidal or shallow-subtidal zones (Figure 2.11) in several locations of the Mediterranean Sea (Pirazzoli et al., 1996; Antonioli et al., 1999). The application of geochemical tools to specific portions of a colony of the species *Dendropoma petraeum* collected in the northwest part of

Sicily revealed for the first time the possibility of using these gregarious organisms in reconstructing the sea-level (Antonioli et al., 1999) and the seawater temperature evolution (Silenzi et al., 2004) of the Mediterranean Sea during the last ~500 years. In a review, Montagna et al. (2008) summarized major geochemical results collected so far, providing a new interpretation of the stable isotopic composition of the vermetid reefs, which enabled a reconstruction of a more accurate seawater temperature range, varying between 17.6°C and 21.1°C during the cold period extending from the sixteenth to the nineteenth century. The temperature range is somewhere in the middle of the present-day annual temperature cycle characteristic of the sampling site (data not shown). Therefore, considering that each sample represents an average of about 30-50 years (Silenzi et al., 2004), each calculated temperature value corresponds to a multidecadal temperature average. Sisma-Ventura et al. (2009) analyzed seven cores of D. petraeum collected along the Israeli coast for their stable isotopic composition, with an average resolution of 6 years. The $\delta^{18}O$ signal extended back in time reveals two cold periods (ca. 1590 and 1700 year AD) in the Levantine basin SSTs, separated by an intermediate warm period (~1600-1680 calendar year). From the comparison with previous temperature data during the cold first half of the eighteenth century from the North Atlantic (Keigwin, 1996; Cronin et al., 2003; Silenzi et al., 2004), Sisma-Ventura et al. (2009) suggested that the eastern basin cooled by 1°C more than the western basin during such a period. In addition, they interpreted the δ^{13} C signal retained in the aragonitic shell as a proxy for primary productivity of the surface water, which was enriched in nutrient levels during this coldest LIA (ca. AD 1700) period, due to increased vertical mixing and upwelling. The oxygen isotope records of recently radiocarbon-dated samples suggest that during the LIA maximum the seawater temperature was about 2°C and 3°C colder than the present day in the western and the eastern Mediterranean basins, respectively.

Although marine sediment cores can provide continuous paleoclimate reconstructions, their utility is often limited by the lack of an accurate age model and adequate time resolution. In the near future, tephrostratigraphic studies on high-accumulation sediment cores from around Italy might lead to more well-dated proxy records covering the last 2k years. Deltaic and turbiditic deposits with sedimentation rates reaching 2m per thousand years, as in the case of the Rhone Delta, provide expanded sequences for the production of detailed paleorecords of past environmental changes, using both continental and marine proxies. However, they are often discontinuous because sediment depot-centers and/or point sources have switched in response to natural/anthropic avulsion of distributary channels. High-resolution seismic profiles are subsequently needed to reconstruct continuous sequences if long time series are needed.

Further, most of the new geochemical proxies (Li/Mg, B, and Nd isotopes) that have been calibrated on Mediterranean living coral samples will be applied to key samples selected from the extensive collection of U-series dated corals available from the Mediterranean Sea (Figure 2.11). Reconstructions with subannual or decadal resolution of seawater temperatures, pH, and water-mass circulation at intermediate and bathyal depths will be obtained for specific time windows spanning 50–100 years (the average lifetime for most of the deep-water coral species) during the last 500k years.

2.9 Borehole Information from the Mediterranean

Borehole temperature profiles (BTPs) have significantly contributed to the understanding of the climate evolution of the past millennium (Jansen et al., 2007). Climate reconstructions based on BTPs assume that surface-air temperature (SAT) is coupled to ground-surface temperature (GST) and its changes propagate to the subsurface by thermal conduction merging with the geothermal temperature gradient at depth. The downward propagation of the climate disturbance is a function of the low thermal diffusivity of the rock, with typical values in the range of 10-6 m2/s. Such low values produce an slow propagation so that first few hundred meters store multicentennial temperature changes at the surface. Also, heat conduction attenuates the amplitude of surface changes with depth (Carslaw and Jaeger, 1959), acting as a lowpass filter that hampers the ability of borehole inversions to recover high-frequency changes. As biological proxy records, there are limitations that contribute to uncertainty in borehole reconstructions (e.g., vegetation and land-use changes, horizontal heat advection, subsurface hydrology, and noise) (Pollack and Huang, 2000), climate reconstructions from this source are viable, and many papers have provided estimations of temperature changes at global, hemispherical, and regional scales (Pollack and Huang, 2000, and references therein). Because of the limited depth of most available boreholes (~300 m on average) (González-Rouco et al., 2009), the part of the climate history that can be reconstructed typically reaches the past half millennium; therefore, inferences about the last 2k years are available at very few locations. The reconstruction of past surface-temperature changes from borehole temperature profiles has no "chronology" in the narrow sense. The GSTHs (ground-surface temperature histories) are the result of the solution of an inverse problem, usually based on a simple analytical representation of the forward model (see, among many others, Mareschal and Beltrami, 1992). The main uncertainties of the time-scale arise from the assumptions made for the forward model (e.g., parameters such as the thermal diffusivity or assumptions of subsurface homogeneity, which need to be carefully assessed). The distribution of most available borehole profiles is shown in Huang and Pollack (1998), a database created under the auspices of the International Heat Flow Commission that compiles on the order of 700 profiles globally, though with a somewhat irregular distribution that clusters more measurements over North America, eastern Europe, South Africa, and Australia. Although this network has been shown to constitute a meaningful sampling of global and hemispheric temperature changes (González-Rouco et al., 2006), inferences at the regional scale are hampered by the low density of information in some areas. The Mediterranean is one of the areas that show still a large potential for future sampling and analysis. Figure 2.12 shows the distribution of locations where BTPs have been analyzed and inverted, producing estimations of past GST changes. Circles represent sites where published analyses have reported about recent temperature changes, and squares correspond to locations with available information in the Huang and Pollack (1998) database that continues to be updated. Because of the relatively shallow depths of available BTPs, the map shows only information regarding temperature changes in the past two centuries. Most of the sites report temperature increases, with the largest

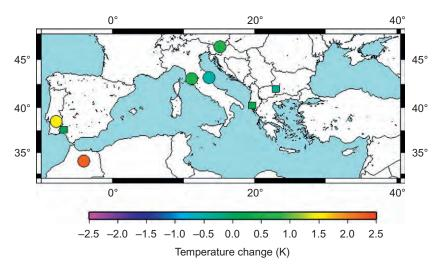


Figure 2.12 Estimated temperature change for the last two centuries from borehole temperature profiles in the Mediterranean. Circles depict published record estimations (see text for details) and squares values obtained from BTPs available in the borehole database described by Huang and Pollack (1998).

values being attained in the western Mediterranean from the analysis of Rimi (2000) of BTPs in Morocco and that of logs in southern Portugal by Correia and Safanda (2001), later updated in Safanda et al. (2007). Several logs nearby in southwestern Iberia from the borehole data set produce in a relatively small region contradictory trends averaging out to no significant warming in the past two centuries. Therefore, the present situation requires further sampling to gain a more robust regional perspective on the estimation of GSTs in the recent past.

The same message can be extended to other parts of the Mediterranean where valuable local information has been obtained, although it is still premature to extrapolate a basinwide pattern. For instance, in Italy, Pasquale et al. (2000, 2005) detect ~0.5 K temperature changes for the past two centuries, but of opposite sign on the two sides of the Apennines, which is found to be compatible with meteorological observations and independent proxy records. In Slovenia, Rajver et al. (1998) report warmings over half a degree for Slovenia, while for the eastern side of the Mediterranean, only a couple of measurements are available in the borehole data set for Albania, and Bulgaria reporting slight warming and cooling of 0.3 K, respectively. Information about temperature changes beyond the past centuries is scarce and for the Mediterranean still only available at a borehole in Slovenia (Rajver et al., 1998), where an almost 2000 m-deep profile allowed for a reconstruction spanning the Holocene and the last glacial period. A transition from present times to a colder LIA-like period is evidenced for the past two centuries of the millennium in the inversion of this BTP as well as a transition from the LIA to warmer temperatures around the fifteenth to seventeenth centuries is also shown. This maximum is preceded at the beginning of the millennium by temperatures about 3-4K lower than present and before that warming in the first millennium toward the Holocene optimum located in this borehole 2k–3k years ago. The amplitude and timing of these values is nevertheless very qualitative because of the diffusive nature of heat conduction and the assumptions on the parameters used in inversion routines that blur temperature changes in the distant past.

The situation briefly described herein highlights the necessity for further sampling in order to attain a more sound picture of Mediterranean-wide temperature changes from borehole estimations. In addition to sampling, future efforts should consider establishing more consistent or coordinated methodological approaches, since it is likely that part of the noise in currently available estimates from BTPs is due to variability produced by different methods and inherent methodological assumptions. Obtaining such information from BTPs in the future would be a step forward in the comparison with other proxy records. BTPs can provide relevant information particularly on the amplitude of low-frequency changes, a part of the signal that in the case of other proxy records is often argued to show more uncertainty (Jones et al., 2009). In addition, the availability of a denser BTP network in the Mediterranean would be useful in the task of performing model-borehole comparisons and constraining model simulations, a path that has been initiated for other areas in which the density of observations is larger (Stevens et al., 2008; MacDougall et al., 2010).

2.10 Vegetation, Land Use, and Fire History in Mediterranean Ecosystems

2.10.1 Mediterranean Vegetation Belts and Climate

With 25,000 estimated species, the flora in the Mediterranean is among the most diverse of any region on earth (Allen, 2001). High floristic and vegetational diversity is linked to strong latitudinal, longitudinal, and altitudinal environmental gradients. Three major units are often used to characterize the Mediterranean vegetation. The thermo-Mediterranean vegetation in the lowlands south of 41–39°N (Carrion et al., 2010a,b) is dominated by evergreen broad-leaved species (e.g., evergreen *Quercus*, *Ceratonia siliqua*, *Olea europaea*, *Chamaerops humilis*, *Myrtus communis*, and *Pistacia lentiscus*) (Lang, 1994). In the transitional meso-Mediterranean belt, evergreen and deciduous trees co-occur, whereas deciduous species (e.g., deciduous *Quercus*, *Castanea sativa*, *Ostrya carpinifolia*, and *Fraxinus ornus*) dominate in the cooler sub-Mediterranean (or supra-Mediterranean) zone (Lang, 1994). In some areas (e.g., Spanish Sierra Nevada, Greece, and Turkey), coniferous taxa such as *Pinus* (e.g., *P. nigra* and *P. brutia*), *Abies*, *Cedrus*, *Cupressus*, and *Juniperus* are frequent in the sub-Mediterranean belt (Lang, 1994). The subdivision of Mediterranean vegetation in these three major units or belts is presented in Figure 2.13.

2.10.2 Vegetation Changes and Land Use

Few forest relicts are preserved around the Mediterranean, a region profoundly altered by human activities since prior to the expansion of the Roman Empire

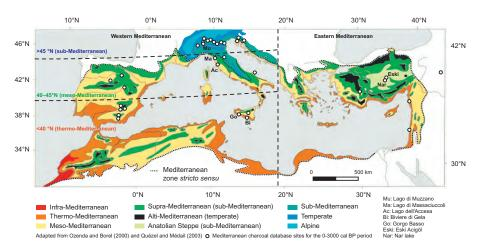


Figure 2.13 Vegetation belts and position of important paleoecological records. Vegetation classification follows Ozenda and Borel (2000) and Quézel and Médail (2003). The dots represent fire-history records used to generate the charcoal synthesis curves (see Figure 2.15). Latitudes were used to group the sites for the charcoal synthesis curves: sites north of 45°N were assigned to the sub-Mediterranean, sites north of 40°N to the meso-Mediterranean, and sites south of 40°N to the thermo-Mediterranean belt (Figure 2.14). Sites located east of 20°E (eastern Mediterranean) were not subdivided into these three vegetation categories.

~2k years ago. In a few regions (e.g., meso-Mediterranean Lago dell'Accesa in Tuscany, Italy) (Colombaroli et al., 2008; Figure 2.14), human impact is detectable palynologically as early as Neolithic times, but more commonly, human disturbance became substantial during the Bronze Age. The late detection of human impact is partly explained by the abundance of palynological indicators of past cultural activity (e.g., Cerealia-type pollen), which are present naturally (or have been naturalized) in the Mediterranean and provide an ambiguous indicator of prehistoric farming activity as compared with northern and central Europe. The date of first major deforestation varies regionally, with some parts of the eastern Mediterranean showing a decline in percent arboreal pollen (AP) associated with cultural land-use indicators from around 5k years BP—for example, at Eski Acıgöl in Central Anatolia (Roberts et al., 2001) and Ioannina in Greece (Lawson et al., 2004). In wetter, more densely forested regions of the Mediterranean, the first significant forest decline occurs later than this, typically during the second millennium BC—for example, at Lago di Mezzano in Latium (Sadori et al., 2004) and at Gölhisar in the mountains of southwest Turkey (Eastwood et al., 1999). At some sites in thermo-Mediterranean Sicily, such as Gorgo Basso, evergreen coastal forests persisted until Greek colonization ca. 700 BC (Tinner et al., 2009). In any case, the overwhelming majority of Mediterranean pollen records show substantial evidence of human impact on vegetation prior to 2k years cal BP. In several cases, this included phases of occupation followed by abandonment and the development of secondary forest, for example, at Birket Ram in the Golan Heights of the Levant (Schwab et al., 2004).

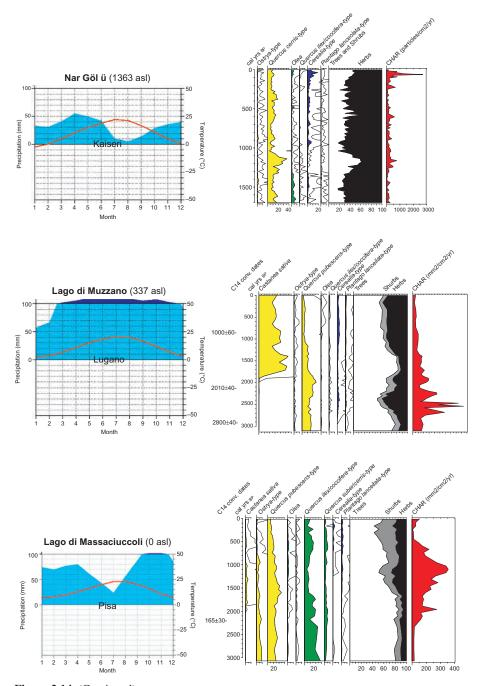


Figure 2.14 (Continued)

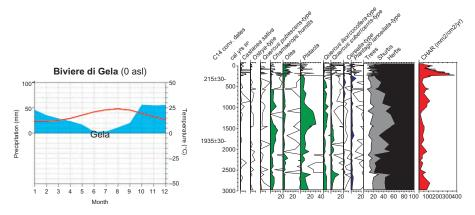


Figure 2.14 Simplified sedimentary pollen and microscopic charcoal diagrams from the lakes Nar Gölü (dry sub-Mediterranean vegetation type), Lago di Muzzano (humid sub-Mediterranean), Lago di Massaciuccoli (meso-Mediterranean), and Biviere di Gela (thermo-Mediterranean) compared with climate diagrams from nearby climatic stations (source of climate diagrams: www.klimadiagramme.com, modified). The chronology of Nar Gölü is based on ²¹⁰Pb and ¹³⁷Cs dating of the top 50 cm and varve counts providing a basal age of 1701 varve years (VY) BP or AD 300. The varve counts were replicated and correlated between two additional cores from different parts of the basin. Comparisons of these three counts show that varve ages from the sequence have maximum chronological uncertainty of 40 years at 1700 VY BP. The chronology of Lago di Muzzano, Lago di Massaciuccoli, and Biviere di Gela is based on age-depth models using calibrated radiocarbon ages. Only terrestrial plant macrofossils were used for dating. The original radiocarbon dates are provided on the left of the pollen and charcoal diagrams. July, January, and annual mean temperatures are around 0°C, 23°C, and 11°C at Nar Gölü; 3°C, 22°C, and 12°C at Lago di Muzzano; 7°C, 22°C, and 15°C at Lago di Massaciuccoli; and 12°C, 25°C, and 19°C at Biviere di Gela. Annual precipitation is around 350 mm at Nar Gölü, 1500 mm at Lago di Muzzano, 900 mm at Lago di Massaciuccoli, and 400 mm at Biviere di Gela. Vegetation composition reflects climate with deciduous trees and shrubs (yellow) decreasing and evergreen trees and shrubs (green) increasing from top (Nar Gölü) to bottom (Biviere di Gela). Note the prominent role of European fan palm (Chamaerops humilis) at the warmest site. Human impact is illustrated by pollen of selected crops (Cerealia-type) and weeds (Plantago lanceolata type). Some trees such as Castanea sativa and Olea europaea are also used as crops. The pollen sum of arboreal pollen (trees and shrubs) is a proxy for woodland or shrubland cover, whereas microscopic charcoal is a proxy for fire activity within ca. 20-100 km around the sites. Original pollen and charcoal data were published by England et al. (2008) (Nar Gölü), Gobet et al. (2000) (Lago di Muzzano), Colombaroli et al. (2007) (Lago di Massaciuccoli), and Noti et al. (2009) (Biviere di Gela). (For interpretation of the references to color in this figure legend, the reader is referred to the web version of this book.)

The "triad" of wheat, olive, and vine was probably established in Bronze-Age Greece and became widely adopted around the shores of the "Roman Sea" (*Mare Nostrum*), along with the cultivation of other trees such as *Juglans regia*, a valuable palynological indicator of agricultural land use. Arboriculture is a prominent

feature around the Mediterranean Sea, with the earliest evidence involving the use of Ficus carica, Juglans regia, and Castanea sativa dating back to the Neolithic period (prior to cal 6000 BP) in the Levant and Italy (Kislev et al., 2006; Tinner et al., 2009; Kaltenrieder et al., 2011). Pollen data suggest Bronze-Age cultivation of J. regia and C. sativa in Greece (Bottema, 1980). During the so-called Beyşehir Occupation clearance phase, pollen evidence from southwest Turkey (Eastwood et al., 1998) suggests an intensification of arboriculture. Typically starting around 3000 cal BP, this exceptionally well-marked cultural landscape phase came to an end ca. 1400 cal BP (AD 600), and was followed by forest regeneration, typically dominated by pine. After 2000 cal BP, the Romans initiated and promoted the large-scale cultivation of C. sativa around the entire Mediterranean Sea, not primarily for fruit, but for timber production (Conedera et al., 2004). The first center of C. sativa cultivation during Roman times was in the Insubrian region of the Italian peninsula (see Lago di Muzzano in Figure 2.14), where precipitation was sufficient to maintain monospecific stands of this rather mesophilous tree. In addition, big rivers and lakes allowed the transport of sweet-chestnut timber to the Po Plain and the adjacent Adriatic Sea (Conedera et al., 2004). Also, in other parts of the Mediterranean, woodland was modified and used as a managed resource for grazing, fuel, and other products, rather than deforested or burned. The dehesa system for using southwest Iberia's cork oak woodlands, for example, has been dated to Bronze Age times through archaeology and pollen research (Stevenson and Harrison, 1992). Analyses from Spain and Italy show that over the millennia anthropogenic fire has decisively contributed to the establishment of the present fire-adapted vegetation types such as sclerophyllous macchia or garriga (Carrion et al., 2003, 2007; Colombaroli et al., 2007, 2008; Vannière et al., 2008; Noti et al., 2009; Tinner et al., 2009; Rull et al., 2011). Many Mediterranean regions experienced a new phase of intensified land management in medieval times (onset ca. AD 700-800) (see Lago di Muzzano and Massaciuccoli in Figure 2.14). This process also occurred on islands—for example, in Crete's White Mountains (Atherden and Hall, 1999) and reached a maximum during the nineteenth and twentieth centuries (McNeil, 1992; Grove and Rackham, 2001). The past millennium has seen Mediterranean scrub and heathlands expand, in large part because of the continual grazing by sheep and goats and repeated anthropogenic burning. As the plagioclimax (i.e., continually humanized) formations of macchia and garriga have increased, subhumid forests have decreased, including deciduous oak and fir. Exotic plants such as eucalypts, agaves, and Indian-fig opuntias have been planted ubiquitously across the Mediterranean during the last 200 years and are currently invading native garriga, macchia, and forest environments.

For most regions of the Mediterranean, human-induced land-cover change is the dominant causal agent during the last 2k years. For example, in a high-resolution, multiproxy varved-lake-sediment record from Nar Lake in central Anatolia, England et al. (2008) found changes in pollen matched closely with historically documented periods of rural land use, but the pollen failed to correlate with an independent climate proxy from stable isotopes within the same sediment core (see Section 2.7). Nonetheless, forest cover remained well developed in a few isolated upland areas of the Mediterranean until historic times. For example, pollen evidence from the cedar

forests of the Middle Atlas Mountains of Morocco suggests continuous unbroken forest through the later Holocene (Lamb and van der Kaars, 1995). In other contexts, individual pollen records are most effective as a paleoclimate signal where major changes in human land-use intensity have been documented as absent.

2.10.3 Fire Activity

The Mediterranean area is one of the most fire-prone regions of the world. Wildfires inflict an annual toll on human life and property, with economic costs reaching billions of euros. Ecological impacts are both immediate and long-lasting, with firetriggered vegetational dynamics ranging in length from decades to centuries. More than 95% of fires in the Mediterranean region are of human origin, including a significant proportion of intentional burning (Moreno, 1998). While fire ignition is predominantly related to human activities, the annual number of fires and area burned are closely related to climatic factors (Piñol et al., 1998; Pausas, 2004; Good et al., 2008; Vannière et al., 2008, 2010). At local to regional scales, past fire activity is well recorded in sedimentary charcoal deposits (Conedera et al., 2009). From these archives, fire appears to have been a natural component of Mediterranean ecosystems already during the Holocene, though increased sedimentary charcoal influx beginning at least 4k years ago is mostly associated with prehistoric and protohistoric forest clearances (Tinner et al., 1999, 2009; Turner et al., 2008, Vannière et al., 2008, 2010; Kaltenrieder et al., 2011). Inverse fire dynamics between the eastern and western Mediterranean that occurred during the last 1k years (Vannière et al., 2011) nevertheless indicate that climate dominates fire dynamics. In the relatively dry east (especially Anatolia), fire activity tended to be limited by sparse biomass, so that in this case, dryer conditions reduced fires (Turner et al., 2008). In the moister and more vegetated west, dry climatic conditions enhanced fire (Tinner et al., 1999, 2009; Vannière et al., 2008, 2011). Thus, similar climatic trends may have resulted in opposite fire-regime changes prior to AD 1000 (Figure 2.15, with a minimum of fire activity in the west at 200 BC and AD 900, corresponding to a maximum in the east; maximum in the west at 800 BC and AD 400, corresponding to a minimum in the east).

Following a period of high fire activity during the Iron Age (ca. 800–200 BC), burning had declined with the onset of the Roman period (200 BC) and remained low until the Migration period, beginning in the West ca. AD 400. However, low fire activity persisted longer in the East, where East Roman and Byzantine rule continued through the Middle Ages (Figure 2.15), while the Umayyad and Abbasid caliphates and their regional successors largely continued late Roman economic and administrative practices in Syria, Palestine, Egypt, and their hinterlands, down to the Mongol invasions in the 1200s. During the twentieth century in much of Mediterranean Europe, fire activity often reached a maximum during phases of land abandonment and secondary scrub-woodland development (Moreno, 1998). Similarly, fire activity increased after the end of Roman rule and the subsequent weakening or disappearance of centralized administration in the western Mediterranean ca. AD 400–800 (Figure 2.15). After AD 1000, charcoal records from the southern and central Mediterranean indicate harmonized changes in fire activity,

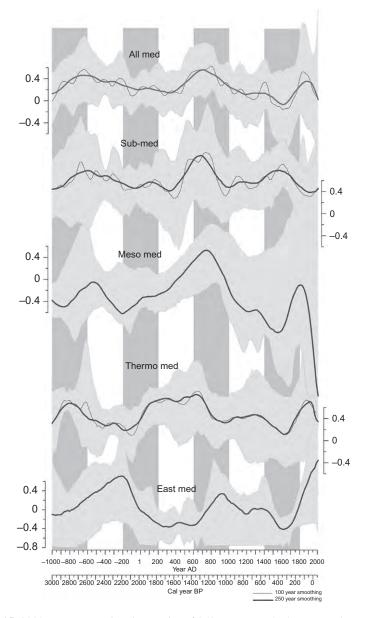


Figure 2.15 3000-Year composite, time-series of 250-year smoothed, *Z*-score charcoal anomalies, from five constituent regions. Synthesis charcoal curves were produced from 34 records for the entire Mediterranean and subregions (see Vannière et al., 2011 for regional partition). The approach follows a protocol that normalizes individual records in order to stabilize the variance and standardize the results (Power et al., 2010). Individual charcoal time series were smoothed as part of a two-stage process by fitting a lowess curve (Cleveland and Devlin, 1988). This procedure prevents higher-resolution records from affecting regional signals and avoids introducing, by interpolation, data into lower-resolution records (see Vannière et al., 2011 for details on methods).

which appear in antiphase with charcoal records from the northern sub-Mediterranean region (Figure 2.14). This pattern is most pronounced during the LIA (AD 1400–1800), again pointing to a substantial climatic influence.

Despite the preponderance of human-caused fire ignition during historic times, favorable fire-weather conditions are important for the propagation of fires (Pausas, 2004; Good et al., 2008). Climate in the Mediterranean region is closely linked to both the temperate Atlantic and the tropical African realms on millennial-to-centennial timescales (Magny et al., 2009; Kaltenrieder et al., 2011; Vannière et al., 2011). Previous studies from southern and central Europe (Tinner et al., 2003, 2005) suggest a rather close link between fire, land use, and European and Greenland climates during the late Holocene. Generally, warmer climatic conditions in Greenland (NGRIP Dating Group, 2006) appear positively correlated with phases of increased fire activity in the western Mediterranean. A direct climatic influence on fire regimes is conceivable, although an alternative working hypothesis suggests that fire excursions were triggered or amplified by changing land-use activities. The pattern of change is similar between the western and eastern Mediterranean during the past millennium, but diverges prior to AD 1000, possibly as a consequence of dissimilar cultural development, fuel availability (see discussion above), or climatic change. To better address this issue, more local paleo-environmental and paleoclimatic reconstructions are needed. Currently, no clear relationship emerges between our charcoal synthesis curves and proxy P-E records in either eastern or western Mediterranean lake records during the last 1500 years.

Taken together, paleoecological evidence shows that the Mediterranean region was profoundly altered by human activities before the expansion of the Roman Empire (ca. 2.2k years ago). Landscape humanization included disruption of natural evergreen and deciduous forests, the introduction of crops, sylviculture, more frequent burning and, primarily as a result of increased fire disturbance, the prevalence of today's maquis (or macchia) and garrigue (or garriga) vegetation. This pattern is in agreement with observations during the twentieth century, wherein much of Mediterranean Europe fire activity often reached a maximum during phases of land abandonment and secondary scrub-woodland development. Increased fire activity, climate variability, and drought in response to global change during the next several decades may severely endanger biodiversity in the Mediterranean region. For example, some remaining relict forest stands (e.g., Picea abies, Abies alba, and Quercus ilex) are close to their climatic and disturbance limits, so that crossing these thresholds may result in irrecoverable diversity losses (Colombaroli et al., 2009; Tinner et al., 2009; Vescovi et al., 2010). An ongoing challenge in interpreting late-Holocene environmental records (e.g., pollen as a proxy for vegetation or charcoal as a proxy for fire) from the Mediterranean is to separate the contributions of climate change and human impact. The use of multiproxy techniques within the same record, careful site selection, appropriate statistical techniques partitioning variance between different causal agencies, and dynamic modeling approaches, however, can do a great deal to disentangle the various forcing mechanisms of long-term environmental change.

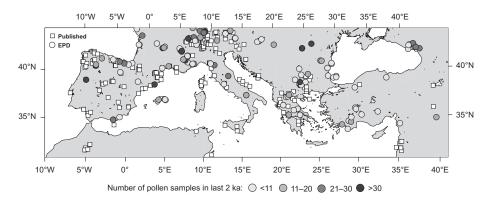


Figure 2.16 The distribution of pollen sites in the Mediterranean region covering the last 2k years. Public data held in the European Pollen Database (EPD), as well as all published sites, is shown shaded according to the number of samples available at each site.

2.11 Pollen Data: Their Distribution and Possibilities/ Challenges for Climate Reconstructions over the Mediterranean

Pollen data represent a widely available source of paleoclimate data for the Mediterranean region over the last 2k years, providing quantitative reconstructions on a comprehensive range of temperature and precipitation parameters. Climate is likely the most important control on vegetation at the regional scale, but nonclimatic factors, including anthropogenic disturbance, may well be significant at individual sites. Lakes, bogs, and other suitable sediment sinks allowing for pollen preservation occur widely, not only in the wetter and higher-altitude regions but also in the more arid lowland areas. Furthermore, the sediments of the Mediterranean Sea itself provide an additional source of information about nearby land regions. Pollen analysis has been undertaken at a large number of these sites for the 2k-year period, and the raw pollen data and chronological information of over 120 of these studies is available from public databases such as the European Pollen Database (EPD) (Figure 2.16). At most sites, wide sampling intervals and radiocarbon dating uncertainties mean that temporal resolution is centennial at best, although high-resolution studies on annually laminated sediments indicate that near-decadal resolution is possible (England et al., 2008; Kamenik et al., 2009). Transfer functions allow raw pollen data to be interpreted as quantitative climate values (Brewer et al., 2007), more commonly using modern pollen surface-sample data sets, but also using bioclimatic models (Wu et al., 2007) and modern plant distributions (Neumann et al., 2007). Applied in this way, pollen data have provided estimates of a large number of different climate parameters in the region, including summer, winter, and annual temperatures and precipitation, growing degree days, and actual and potential evapotranspiration and moisture stress (Table 2.3).

 Table 2.3 A Summary of Holocene Pollen-Climate Studies for the Mediterranean Region

Author	Region	Sites	Time	Methods	Climate Parameters
Davis et al. (2003)	Europe	EPD, Pangeae, Other	0–12k	MAT (PFT)	MTCO, MTWA, TANN
Eastwood et al. (2007)	Turkey, Greece, Iran	Ioannina, Van, Golhisar, Zeribar	0–10.5k	MAT (PFT)	PANN
Cheddadi et al. (1998)	Morocco	Tigalmamine	0-10.5k	MAT	TJan, TJul, PANN
Allen et al. (1996)	Northwest Spain	Laguna de la Roya, Sanabria Marsh	0–20.5k	RS	MTCO, GDD5, AET/ PET
Allen et al. (2002)	Southern Italy	Monticchio	0–15k	RS	MTCO, GDD5, AET/ PET
Kelly and Huntley (1991)	Central Italy	Lago di Martignano	0–11k	RS	Tjan, Tjul, TANN, PANN
Bordon et al. (2009)	Albania	Lake Maliq	0.5–16k	MAT	MTCO, MTWA, TANN, GDD5, Psum, Pwin, PANN
Combourieu Nebout et al. (2009)	Alboran Sea	ODP976	0.2–25k	MAT	Twin, Tsum, TANN, Pwin, Psum
Neumann et al. (2007)	Israel	Birkat Ram	0-6.5k	PDF (MCR/Baysian)	Twin, Tsum, PANN
Peñalba et al. (1997)	Northern Spain	Quintanar de la Sierra	0–13.5k	MAT	Tjul, TANN, Pjul, PANN
Di Donato et al.	Central Italy	Sele Plain, Gulf of Solemo	0–35k	MAT	TJan, TJul, TANN, PANN

(Continued)

Table 2.3 (Continued)

Other Holocene pollen-climate studies from the Mediterranean region

Author	Region	Sites	Time	Methods	Climate Parameters
Cheddadi et al. (2009)	Morocco, Algeria	Ifrah, Chataigneraie	4.5–25k	MAT	Tjan, Pann
Davis and Stevenson (2007)	Northeast Spain	Laguna Guallar, Hoya del Castillo	5.5–9.5k	MAT (PFT)	MTCO, MTWA, PANN
Dormoy et al. (2009)	Alboran and Aegian Sea	ODP976, SL152	4–15k	MAT, NMDS/GAM, PLS	MTCO, MTWA, Pwin, Psum
Kotthof et al. (2008)	Aegian Sea	SL152	4.3–10.3k	MAT (Biome Constrained)	MTCO, MTWA, PANN, Pwin, Psum
Huntley et al. (1999)	S Italy	Monticchio	11.5–15.5k	RS	MTCO, GDD5, AET/ PET
Brewer et al. (2007)	Europe	EPD, Pangeae, Other	6k	MAT (PFT)	MTCO, GDD5, AET/ PET
Cheddadi et al. (2009)	Europe	EPD	6k	MAT	MTCO, GDD5, AET/ PET, P–E
Wu et al. (2007)	Eurasia	EPD	6k	IM	MTCO, MTWA, TANN, GDD5, Pjan, Pjul, PANN, AET/PET
Conner and Kvavadze (2008)	Georgia	Misc	14–1k	WA	PANN
Finsinger et al. (2007)	Italy	Misc	0k	WA, WA-PLS	Twin, Tsum, Pwin, Psum
Barboni et al. (2004)	Mediterranean	Misc	0k	Plant Traits Study	

Methods: MAT, modern analogue technique; MAT (PFT), MAT (plant functional type); MCR, mutual climatic range; PDF, probability density function; RS, response surface; NMDS, non-metric multidimensional scaling; GAM, generalized additive model; IM, inverse modeling.

Climate parameters: MTCO, mean temperature of the coldest month; Twin, winter temperature; Tjan, January temperature; MTWA, mean temperature of the warmest month; Tsum, summer temperature; Tjul, July temperature; TANN, mean annual temperature; Pwin, winter precipitation; Pjan, January precipitation; Psum, summer precipitation; Pjul, July precipitation; PANN, annual precipitation; AET/PET, actual/potential evapotranspiration; P–E, precipitation minus evaporation.

Pollen data reflect changes in vegetation (see also Section 2.10) that are influenced not only by climate but also by other natural factors such as migration lag, ecological competition, succession, disease, soil development, and fire. To these are added human impacts such as deforestation, plantation, erosion, grazing, cropping, and, again, fire. The Mediterranean region has experienced a long history of human impact, as many pollen records clearly reflect (Pons and Quézel, 1998; de Beaulieu et al., 2005). Nonclimatic influences on the pollen record, especially human impacts, are a potentially significant source of noise or error in climate reconstructions, becoming particularly important over the last 2k years as (despite abatement during some periods in some regions) population expanded and agriculture intensified overall (Kaplan et al., 2009). Nevertheless, analysis of modern pollen surface-sample data sets can still demonstrate significant relationships between pollen and climate, even in today's highly modified landscape (Barboni et al., 2004; Finsinger et al., 2007, and other references in Table 2.3). The effect of nonclimatic influences are captured in error ranges that reflect the performance of the transfer function, both in cross-validation of the modern training set and in the fossil reconstruction. These error ranges vary according to the data set and calibration method and are difficult to compare. Furthermore, typical error ranges on the order of ±0.8–1.6°C are probably close to the maximum amplitude of change experienced over the last 2k years. For all these reasons, pollen data must be used with caution over this period, but this is no reason to abandon these data entirely.

One approach to reducing error is to select sites where evidence of human impact in the pollen record has been minimal, although most pollen diagrams indicate some form of disturbance, even in remote mountain areas (Allen et al., 1996; Peñalba et al., 1997; Cheddadi et al., 1998). Even where this is possible, modern surfacesample calibration data sets require samples from across a wide climatic range, and therefore from a wide range of locations that necessarily include more disturbed areas. Other authors using the modern analogue technique (MAT) have constrained the selection of modern analogues from those of the same biome (Prentice et al., 1996) as the fossil sample, in an attempt to reduce the influence of human impacts (Bordon et al., 2009). In Davis et al. (2003), modern and fossil pollen data were matched based on Plant Functional Type (PFT) scores (Prentice et al., 1996) rather than on taxa percentages, thereby excluding the influence of changes in taxa of the same PFT, which may have resulted from nonclimatic factors. The same study also used four-dimensional gridding (three-dimensional space plus time) to integrate the results of many hundreds of sites, allowing an underlying regional climate signal to emerge from individual site records potentially subject to local impacts. However, by assimilating multiple age-depth models, each with its own dating uncertainty, this technique may reduce temporal resolution. Furthermore, uncertainties in these reconstructions are likely to be large in relation to climatic changes experienced over the short periods covered. Areas of uncertainty include the response time of long-lived vegetation, such as trees, and errors generated by pollen-climate transfer functions when nonclimatic influences have had important impacts on present and past vegetation distributions. Records from large lakes and marine cores represent an alternative to this method, since in drawing their pollen rain from a wide region they integrate vegetation change over a large spatial area without also integrating dating uncertainties from multiple sites.

The detection of common changes in pollen records over a large spatial area has been crucial in resolving the debate about whether the observed expansion of Mediterranean schlerophyll vegetation during the last 6k to 8k years was the result of climate change or human impact. This is clearly important for the interpretation of pollen-based climate reconstructions for this period. Some authors maintain that the evidence remains ambiguous (De Beaulieu et al., 2005), but others suggest that the synchronous and extensive nature of the expansion points primarily to a climatic cause (Huntley and Birks, 1983; Jalut et al., 1997, 2008; Huntley, 1998, 1990a,b; Davis et al., 2003; Sadori, 2007). This change in vegetation would suggest a progressive warming and increase in aridity in the mid- to late Holocene that is also supported by other proxies, including lake-level reconstructions (Harrison and Digerfeldt, 1993), fossil wood physiology (Terral and Mengual, 1999), isotopic analysis of speleothems (McGarry et al., 2004) and lakes (Roberts et al., 2008), and foraminifera-based SST reconstructions (Melki et al., 2009). However, more recent lake-level, pollen, and charcoal evidence (Magny et al., 2007; Noti et al., 2009; Tinner et al., 2009) question the notion of a persisting mid- to late-Holocene warming and aridity trend over the entire Mediterranean region, while continuous cross-correlation analyses emphasize the role of human impact for the expansion of highly flammable sclerophyllous maquis and garrigue vegetation (Colombaroli et al., 2007). A contrary trend, involving late-Holocene cooling, seems to be reflected in some alkenone-based SST reconstructions from the Mediterranean (Marchal et al., 2002). But more recent studies suggest that the common understanding that this proxy reflects annual temperatures may not hold true in this region (Versteegh et al., 2007). This is so because the two main periods of alkenone production are spring and fall, as demonstrated by water-column and sediment-trap studies in the northwest Mediterranean (Ternois et al., 1996; Sicre et al., 1999).

A characteristic feature of the Mediterranean is the complexity of local climates resulting from the dissecting mountainous relief; the interaction of competing air masses from the Atlantic, North Africa, and continental Europe; and the effects of the Mediterranean Sea itself. This leads to strong horizontal and vertical climatic gradients in the region and the possibility that these can be dramatically modified at a local scale in response to subtle changes in regional climate. This can mean a strong vegetation response to climate change in certain sensitive locations, accompanied by contrary responses at nearby sites. Analogously, Davis et al. (2001) identified contrary trends in Holocene moisture availability on opposing sides of the Sierra Nevada rain shadow, while Cheddadi et al. (1998) note that a late-Holocene cooling found in Morocco contrasts with a warming trend identified by Allen et al. (1996) in northwest Spain. Davis and Brewer (2009) also identify a contrary warming and cooling between high- and low-altitude sites during the mid-Holocene in the Mediterranean. This suggests that the regional significance of climatic changes observed at individual sites in the Mediterranean must be interpreted with caution, particularly when using climate models that operate at low (horizontal and vertical) resolutions. This could be argued for all climatic records from the region, but pollen data has the advantage of occurring widely enough that records from individual sites can be assimilated to provide a more accurate assessment of regional climatic change (Davis et al., 2003). Marine pollen records also effectively assimilate vegetation change over large regional areas, while also providing data for lowland arid areas where there may be few suitable terrestrial sites. Interpretation of pollenclimate marine records, however, present a number of problems, not least that with such a potentially large and ill-defined pollen source area, it is difficult to determine the source-area climate. This can be only loosely related to the marine-site location, making it problematic to evaluate the ability of marine pollen surface samples to predict sample-site climate (Combourieu Nebout et al., 2009). Evidence suggests that marine records may also be biased to pollen produced from higher mountain areas (Combourieu Nebout et al., 2009) or pollen in river outflows (Beaudouin et al., 2007) and that source areas may change over time as prevailing atmospheric circulation changes (Magri and Parra, 2002). A further problem relates to the low pollen counts found in marine pollen records. These typically range from 100 to 300 pollen grains per sample, significantly lower than the counts of 500 grains per sample usually considered necessary to ensure statistically reliable pollen analysis (Birks and Birks, 1980). The reliability of smaller changes in the pollen record can therefore be difficult to evaluate, and with it, any pollen-climate reconstruction based on such changes. The low pollen count arises from a reduced pollen rain and, more subtly, from the overrepresentation of Pinus pollen in the marine pollen record, since it can travel for longer distances over the sea. However, Pinus also forms an important part of the woodland cover in the Mediterranean, so that its exclusion could lead to underestimation of precipitation, particularly where the transfer function cannot be guided by other equivalent taxa. Evaluation of transfer functions excluding Pinus have so far only been undertaken on large surface-sample data sets covering the entire Eurasian region (Dormoy et al., 2009); the reliability of such approaches in the specific context of typically Mediterranean vegetation remains to be evaluated.

Future work will likely concentrate on reducing the uncertainties just discussed, through careful site selection, integrated multisite and multiproxy analysis, increasing temporal (sampling) resolution, and improvements in pollen-climate modeling, including the development of larger modern pollen training sets specific to the Mediterranean region. These efforts are also likely to benefit from ongoing community-based initiatives to improve pollen data sharing (the European Pollen Database), the understanding of vegetation–pollen relationships (LANDCLIM), and the dynamic modeling of climate and nonclimatic influences on vegetation (TERRABITES).

2.12 Sea-Level Variations over the Last 2000 Years in the Mediterranean

Chapter 4 of this book (Gomis et al., 2012) deals with Mediterranean sea-level variability and trends within the instrumental period and in future projections. Sea-level

variations are the sum of climatic and geological factors (Lambeck et al., 2010a,b), which can be divided into: (1) changes in water volume (ice sheet and alpine glaciers melting, thermal expansion of sea water masses), (2) vertical land movements (tectonic, geological, and anthropogenic subsidence), and (3) glacio-hydro-isostasy rebound of the sea floor and the continental lands, consequences of ice melting, and sea-level increases mediated by lithosphere rheology responses. While water volume changes (1) are global factors and thus climate- and time-dependent, while both land-movement factors (2 and 3) are regional and local, and therefore time- and site-dependent (Milne et al., 2009). In this sense, any oscillation recorded along a single coastal sector should be defined as a relative sea-level change, and its determination requires a multiparameter approach (Morner, 2010). Timing and dynamics of the ice-volume equivalent sea-level contribution in the Mediterranean area during the Holocene are discussed in many papers (Lambeck et al., 2004a). Available data clearly describe the sea-level rise during the Early and Middle Holocene (see Milne et al., 2009, and references therein): in this period the sea-level rose by more than 100 m in 10k years (Fairbanks, 1989; Bard et al., 1996). The sea level reached an elevation quite close to the present one at 4k to 6k years BP. Fewer data are available for the past 2k years, mainly because the sea level rose no more than a few decimeters and few markers can detect such small variations.

In the Mediterranean Sea, a very complex area from a geodynamic point of view, local tectonic and glacio-hydro isostasy varies significantly site by site. During the last 2k years, the values of such local displacements (uplift or downlift) may well have been greater than the global sea-level rise. This makes it impossible to define a sea-level curve valid for the whole basin. However, during the last 2k years, available data and models (Lambeck et al., 2004b) converge on a total eustatic contribution very close to 13 cm, whether such a rise occurred gradually or only in recent times. As a consequence of glacio-hydro isostatic adjustments, in tectonically stable areas the coastal lines of 2 ka vary between 0 m (Eastern Mediterranean) (Sivan et al., 2004) and ~2 m (Central Mediterranean) (Antonioli et al., 2007) below the present sea-level. It is widely accepted that long-term vertical displacements due to tectonics can be determined by comparing the present height of paleo-sea-level markers formed during the Last Interglacial maximum with the well-known paleoeustatic elevation at that time (6 \pm 1 m above the present sea level 125 ka BP) (Nisi et al., 2003). This allows the long-term contribution of tectonics to relative-sea-level variation to be reliably measured. Determination of short-term displacements at a given site requires a reliable glacio-hydro-isostatic model: by comparing the expected height of sea level deduced by the model with the height of well-dated paleo-sea-level markers at a certain time, it is possible to obtain accurate measurements of recent vertical movements (Lambeck et al., 2010a).

With this in mind, isostatic models can be the key to understand the relative sea level of the recent past. Many models try to describe the Mediterranean isostasy (Peltier et al., 2002; Lambeck and Purcell, 2005; Stocchi and Spada, 2007) over this period. In particular, the Australian National University model (Lambeck et al., 2004a, 2006, 2010a,c) was tested in the Mediterranean by comparing stratigraphical and morphological evidence, supported by Th/U and ¹⁴C datings, with model data

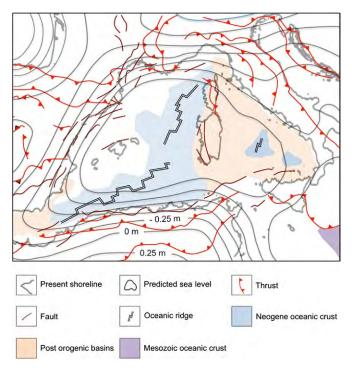


Figure 2.17 The predicted sea-level lines of 2 ka ago (redrawn by Lambeck and Purcell, 2005) are superimposed on a simplified tectonic sketch (redrawn by Barrier et al., 2004) of the western Mediterranean. Through this comparison it is possible to note that to an apparently homogeneous distribution of the expected sea-level of 2 ka bp, corresponds a complex geodynamic pattern of the region. Such evidence might (partially) explain why not all the published paleoeustatic data fit with isostatic predictions along the Mediterranean, especially where models are not calibrated with field evidence. (For interpretation of the references to color in this figure legend, the reader is referred to the web version of this book.)

from hundreds of sites (Lambeck and Bard, 2000; Lambeck et al., 2004a,b, 2010a). However, not all the data available for the Mediterranean seem to be in agreement with the sea level predicted by isostatic models (Pirazzoli, 2005). This is probably due to the complexity of the lithosphere (Figure 2.17), with the convergence of many plates, the presence of regional thrust faults, subduction areas, interplate volcanism, oceanic spearing ridges, extensional basins, alpine folds, and thrust belts (Faccenna et al., 2001, 2004, for the Central Mediterranean geological history).

Geological vertical movements are a fundamental component of relative sealevel oscillations along Mediterranean coastlines. For instance, sea-level uplift of up to 10 m in western Crete (Greece) after the AD 365 earthquake (Shaw et al., 2008) is verified by tidal notches and marine terraces formed at that time, as well as by the ancient harbor of Falasarna, all now far from the sea. In the North Adriatic Sea, data from coastal and deep-sea cores show that during the Holocene this sector was affected by strong subsidence (Lambeck et al., 2010a). These lines of evidence

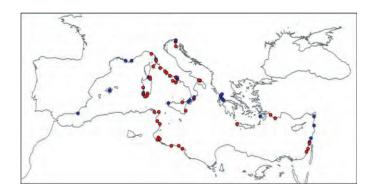


Figure 2.18 Sketch of the Mediterranean Sea including the main sites with sea-level markers of 2.0 ± 0.5 ka BP (blue circles: bio- and geological makers; red circles: archaeological remains) cited in the present review (Lambeck and Bard, 2000; Morhange et al., 2001; Lambeck et al., 2004a,b; Sivan et al., 2004; Pirazzoli, 2005; Antonioli et al., 2007; Vött, 2007; Silenzi et al., 2009; Anzidei et al., 2011a,b; Lambeck et al., 2010a; Tuccimei et al., 2010). (For interpretation of the references to color in this figure legend, the reader is referred to the web version of this book.)

clearly illustrate that in the Mediterranean basin, apparently proximate regions have had very different relative sea-level histories. Vertical movements in a coastal sector can be reconstructed over long periods by using marine isotope stage (MIS) 5.5 (Last Interglacial, 125k years) markers, such as erosional and depositional forms (tidal notches, marine terraces, erosional platforms, paleobeaches), where these are present. In the absence of vertical tectonic movements, these markers are elevated 6-8 m above present sea level (see Nisi et al., 2003; Ferranti et al., 2006, in press). Several markers can be successfully used as paleo-sea-level proxies. Since the Mediterranean lacks tropical corals, many other markers of past sea level have been tested across the Mediterranean basin (Figure 2.18). Some of those most used include archeological remains (fish tanks, wells, harbors, prehistoric food remains); beach rocks; paleobeaches, marsh environments, or lagoons; fossil serpulid overgrowth on submerged speleothems; speleothems; tidal notches; vermetid reefs; and the slope of river terraces (see also the review in Lambeck et al., 2004a, 2010b, for main references). Along the western Italian coast, Lambeck et al. (2004b) found a local relative-sea-level increase of 1.35 ± 0.07 m, on the basis of Roman archaeological remnants dated 2k years ago. They applied glacio-hydro-isostatic adjustments, thus accounting for the response of the Earth's crust to the redistribution of ice sheets, which reduced the increase to $0.13 \pm 0.09 \,\mathrm{m}$. This corresponds to an increase equivalent to that which the Mediterranean has experienced over the past century (Lambeck et al., 2004b). Thus, they conclude that the sea-level rise observed over the last 2k years might all have happened over the last 100 years. It is worth mentioning that previous researchers using the same values as Lambeck et al. (2004b) estimated sea-level rise in that area to be on average about 0.6 m less than Lambeck et al. (2004b) suggest (see Pirazzoli, 1976; Auriemma and Solinas, 2009,

for an assessment of the confidence in the various types of archaeological remnants). Antonioli et al. (2007), on the basis of tidal notch data and archaeological sites, have found Sardinia tectonically stable and sea-level change there consistent with the isostatic model of Lambeck et al. (2006). In particular, they find an increase of relative sea level by up to 2.0 ± 0.23 m over the last 2k years.

If Lambeck et al. (2004b) are correct, then there is no discrepancy between the trends from land movements and the tide gauge records. The overall sea-level change reflects a relatively quiet period of eustatic change, lasting for ~1800 years, which ended about 200 years ago. Along continental Spain and in Sicily (Italy), preliminary data based on seven radiocarbon analyses performed on D. petraeum (Silenzi et al., 2009) show that the sea level rose (with respect to the present level) from -27.5 ± 1.6 cm in the year 435 \pm 40 BC to -10.5 ± 1.6 cm in the year AD 429 \pm 45, with a rate of 0.20 \pm 0.02 mm/yr for this period. These data are comparable to the present regional sea-level rise in the Mediterranean and to the eustatic level reconstructed by Lambeck et al. (2004b) based on the Roman piscinae. During the past three centuries, radiocarbon data on vermetids suggest that the sea level has risen at a rate of 0.32 \pm 0.07 mm/yr and 0.35 \pm 0.07 mm/yr in Spain and Sicily, respectively (Silenzi et al., 2009). Tuccimei et al. (2010) suggest that the Spanish island of Mallorca has not experienced any sea-level rise over the last 2800 years. Their conclusions clearly contradict Lambeck et al. (2004b), as well as the direct estimates of Marcos and Tsimplis (2008) for an average basin sea-level rise of about 1.2 mm/yr. Along the Mediterranean coast of France, Laborel et al. (1994) and Morhange (1994, 2001), based on in situ Lithophyllum lichenoides and Balanus sp. remains, suggest the relative sea level constantly rose during the last 5k years, with a total increase of 1.5 m, until the period beginning ca. 1500 CE, when levels became nearly stable and remained so through the past century.

Moving to the eastern Mediterranean basin, Vött (2007) has produced sea-levelchange curves for seven coastal areas of northwestern Greece. The range of relative sea-level changes identified varies between 3.5 and 13 m over the last 8k years. Along the Turkish coasts (between Knidos and Kekova), Anzidei et al. (2011a) reported that the relative sea level rose between 2.4 and 4.5 \pm 0.3 m during the last 2.3k years. Such values are due to the high rate of tectonic subsidence that affects southwest Turkey (1.48 \pm 0.3 mm/yr). Along the Israeli coast, Sivan et al. (2004) determined the past sea level on the basis of 64 coastal water wells from the first century AD to the mid-thirteenth century AD. Results show that at the beginning of the Roman period (1950 years BP), relative sea level was very close to the presentday level; during the Crusade period (AD 1001-1265) the mean relative sea level was 40 cm below the present one. Toker et al. (2012) provide evidence supporting a sealevel drop of up to about 50 ± 20 cm at the eastern coasts of the Mediterranean basin (Israel) during the period AD 900 -1300. The estimate of Toker et al. (2012) is based on a variety of archaeological remains, mostly from the Crusader period, compared with other archaeological and biological proxies of sea level from the periods before and after. Anzidei et al. (2011a), studying the coastal sector from Akziv to Caesarea, reported a eustatic rise of 13.5 ± 2.6 cm during the past two millennia, in agreement with Lambeck et al. (2004b).

For the southern Mediterranean, including the coasts of Tunisia (15 sites between Tunisia and Jerba Island) and western Libya (4 sites between Sabratha and Leptis Magna), Anzidei et al. (2011b) analyzed Punic and Roman age archaeological remains. Markers for sea level during the last 2k years that they analyze include pools, harbors, quarries, fish tanks, slipways, a road, and a tidal notch. From these results, they conclude that, along the coast of Tunisia and Libya, local relative sea level has increased 0.2–0.5 m during the last 2k years. They attribute the observed changes primarily to eustatic and glacio-hydro-isostatic variations, with some minor vertical tectonic movements.

In order to maximize the reliability with which the isostatic model can predict past relative sea levels, future studies are expected to extend the calibration of models with field data to the entire Mediterranean coastline, following the approach of Lambeck et al. (2004a,b, 2010a,c) and Pirazzoli (2005). Moreover, the contribution offered by short-term alpine glacier variations and water-column height oscillations, including thermal expansion, to the isostatic signal of the Mediterranean area should be reconsidered. New high-resolution sea-level proxies (e.g., archaeological remains, vermetids, *Lithophyllum lichenoides* and *Balanus* sp., foraminifera, testate amoebas and diatoms, and speleothems) need to be tested and compared to each other.

2.13 Paleoclimate Modeling and Data Assimilation for Paleoclimatological Analysis in the Mediterranean

Analyzing proxy-reconstructed paleoclimate records and models in tandem allows for the evaluation of climate transitions through the analysis of forcing and feedback mechanisms in past and future climate changes. In return, model simulations can aid in the interpretation of the causes of observed variations in paleoclimate data. Models sometimes make it possible to separate the externally forced climate signal from internal variability (to the extent that signal and noise are distinguishable), a level of analysis that proxy data alone cannot support. But all such analyses require that data and model simulations can be meaningfully compared (Lohmann, 2008). Modeling efforts contribute to this overall project from three distinct perspectives: (1) through methodological evaluation using pseudoproxies, (2) through the development of model-based analogue reconstructions, and (3) through the use of assimilation approaches to generate model simulations that are closest to the available observations.

Present climate models lack the spatial resolution to provide a detailed view of the evolution of the climate in the Mediterranean. Neither smaller-scale factors, such as complex coastlines and orography and short timescale sea-land interactions, nor major processes, such as the connection between the Mediterranean Sea and the North Atlantic, can be represented realistically. Some global simulations are available, however, that allow for an evaluation of simulated variability in the past millennia. A few experiments, the results of which are shown in Figure 2.20, will be briefly discussed: a 7k-year-long run (OETZI) and two simulations of the past millennium

(ERIK1 and ERIK2; González-Rouco et al., 2003, 2006; Zorita et al., 2005) with the model ECHO-G; one simulation over the last 500 years with the model HadCM3 (Tett et al., 2007); and one simulation over the last 1150 years with the model CSM (Ammann et al., 2007). The ERIK1 and ERIK2 runs were driven by the same forcing, the only differences between them being the initial conditions in year 1000. Since the real initial conditions are not known, the spread between the two simulations can yield a rough estimate of the influence of this uncertainty on the simulations. The OETZI simulation is a much longer simulation, using the same model starting in year 7000 BP; in addition to the solar and greenhouse gas forcing implemented in ERIK1 and ERIK2, this simulation included slowly varying orbital forcing. For the past millennium, OETZI is more similar to ERIK2 in the period 1000–1300 than to ERIK1, indicating that the initial conditions in ERIK1 may be too warm (Goosse et al., 2005; Osborn et al., 2006).

The simulation with HadCM3 covers the past 500 years: in addition to solar variations, volcanism, and greenhouse gases, it also included orbital forcing and forcing by changes in land cover (Tett et al., 2007). The CSM simulation, starting in AD 850, used the same forcings (Ammann et al., 2007).

The most relevant factor determining the differences among the simulations on the global scale are the external forcings used and the climate sensitivity and thermal inertia of each model. The amplitude of reconstructed variations of solar output is based on the calibration of ¹⁰Be or ¹⁴C records. The latest estimations tend to yield smaller-amplitude variations. The total solar irradiance (TSI) change between the present and the Late Maunder Minimum (end of seventeenth, beginning of eighteenth century) was estimated in the 1990s to be 0.25% (Lean and Rind, 1999), but more recently, much smaller values, on the order of 0.1%, have been published (Steinhilber et al., 2009; Figure 2.19).

The simulations presented here lay in the possible upper and middle ranges of the amplitude of TSI. Furthermore, although the ¹⁰Be and ¹⁴C records agree in their time evolution (Bard et al., 2000), they may disagree in particular multidecadal periods (Figure 2.20). The magnitude of the volcanic forcing, estimated based on acidity analysis of polar ice cores, is still uncertain for the past millennium (but cf. case made for volcanic forcing and MCA in Goosse et al., 2012), and even more for periods further back in time. Also, the implementation is different among models, being more realistic in HadCM3 and CSM than in ECHO-G.

Finally, the orbital forcing may become discernible for the longer timescale: the position of the perihelion has been advancing within the calendar year from July, about 10k years ago, to early January at present (Berger and Loutre, 1991). This shift should cause a slow cooling of Northern Hemisphere summers. The effect, included in all the simulations except ERIK1 and ERIK2, is essentially insignificant over the past centuries. The upper panel of Figure 2.20 shows the evolution of temperature in the Mediterranean basin as simulated with different climate models. OETZI, the only simulation covering the last 2k years, displays quite stable temperature conditions in the first millennium, with wider variations in the second millennium mainly characterized by the strong cooling during the LIA (from about 1400 to 1800): about 2.0°C by comparison with the twentieth century mean, and slightly greater in winter than in summer.

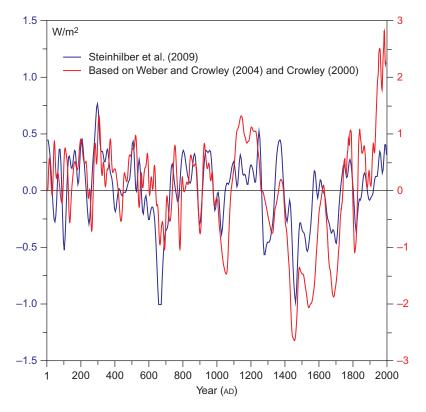


Figure 2.19 Reconstructions of total solar irradiance in the last 2k years. The record by Steinhilber et al. (2009) is based on the ¹⁰Be record. The red line is based on the ¹⁴C record in tree rings in 0–1000 and on ¹⁰Be thereafter. Note the different scaling for both curves. (For interpretation of the references to color in this figure legend, the reader is referred to the web version of this book.)

The stable conditions during the first millennium are probably related to the fairly constant value of TSI in the Weber et al. (2004) reconstruction, which lacks the sharp minimum in the decades around AD 600 that are prominent in the Steinhilber et al. (2009) record (see Figure 2.19). The two shorter ECHO-G simulations over the second millennium display a very similar evolution, quite probably caused by the external forcing. The simulation with the models HadCM3 and CSM, on the other hand, reflect much narrower past variations over the last 500 and 1150 years, respectively. The different external forcings used in the simulations and the different climate sensitivities modulate the magnitude of the temperature variations. However, the temperature patterns show some discrepancies as well. Figure 2.21 displays the simulated annual temperature anomalies in the Late Maunder Minimum (1680–1710), a cold period within the millennium (Jansen et al., 2007; see also Luterbacher et al., 2004, 2006, and information in this chapter). The cooling trends are more pronounced for northern parts of the Mediterranean in the CSM and ECHO-G

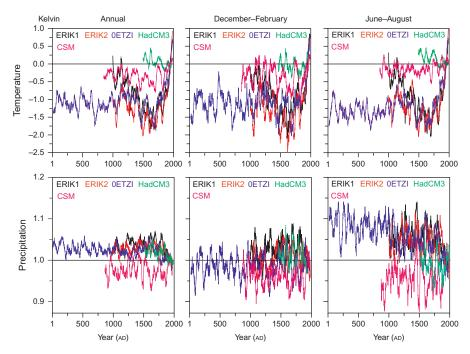


Figure 2.20 Evolution of the air temperature and precipitation in the Mediterranean region (30°N–45°N; 10°W–40°E) simulated by ECHO-G, HadCM3, and CCSM. The curves represent the respective temperature anomalies or the ratio to the mean precipitation in 1900–1990. All are smoothed with a 31-year running mean.

simulations. In ECHO-G they are stronger in midcontinent; in CSM, they are more marked near the Atlantic Ocean. On the other hand, the HadCM3 model produces warmer temperatures than in the twentieth century in the northern areas of the Mediterranean domain. This different pattern is mostly caused by the temperatures in the summer season (not shown), which, as indicated in Figure 2.21, displays a surprising negative trend through the past few centuries. Proxy-based reconstructions of summer temperature can, therefore, specifically assess the validity of the HadCM3 simulations in this area.

Climate reconstructions in the Mediterranean region, therefore, have the potential to discriminate among these different global models. Important aspects in this respect would be to ascertain with confidence the overall amplitude of the temperature variations in the past and whether or not the temperature variations in the second millennium were larger than in the first. In the first millennium, there are important target periods that offer also a possibility to distinguish between reconstructions of solar irradiance, such as the decades around AD 600, in which societies were probably less resilient to climate vagaries. Strong climate anomalies in this period indicated by historical or natural archives presented in this chapter would be helpful to reduce the uncertainty originating in an unconstrained suite of climate models.

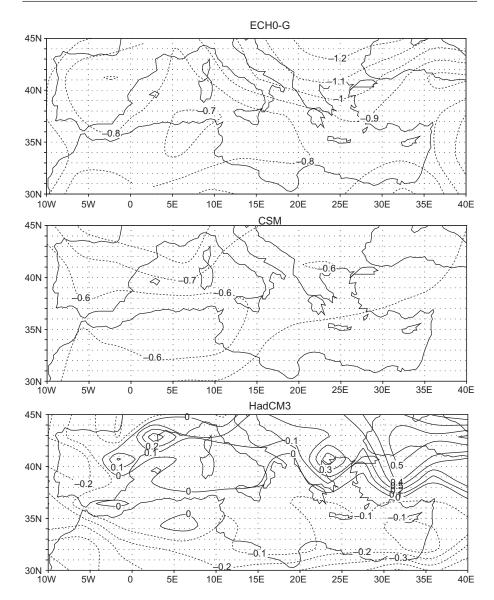


Figure 2.21 Spatial pattern of simulated mean annual temperature deviations (with respect to the 1900–1990 average) in the Late Maunder Minimum (1680–1710) simulated by three different global climate models in the Mediterranean region.

Precipitation is a very important variable in this region. The Mediterranean has been identified as a hot-spot region (Giorgi, 2006), with temperature projections higher than the global mean. However, projections of precipitation are still uncertain, and the comparison between climate simulations and reconstructions will be particularly important to evaluate the skill of climate-model projections at regional scales. In

fact, the climate models considered here do not quite agree in the simulated precipitation anomalies in the past few centuries (see Figure 2.20, lower panel), both on an annual and a seasonal basis. Annually, ECHO-G and HadCM3 both indicate higher precipitation in the last 500 years than at present, and the longer ECHO-G simulation indicates that this could have happened also for the last 2k years. The recent period would thus have been an exceptionally dry period that would continue into the future if the projections by the ECHAM5 model turn out to be correct. On the other hand, the CSM model simulated lower annual precipitation in the last 1200 years than at present. The disagreement between ECHO-G and HadCM3 on the one hand and CSM on the other is also reflected in the simulated winter precipitation in the past few centuries, although at longer timescales the ECHO-G model simulates roughly stable or somewhat lower precipitation over the last 2k years. In the summer season, it is the ECHO-G model that simulates higher precipitation in the past and thus disagrees with CSM and HadCM3. Winter precipitation, which in this region represents the bulk of the annual total (Xoplaki, 2002), is partly controlled by the northern annual modes (Arctic Oscillation, AO/NAO; strongest link over the western Iberian Peninsula with an explained variance of ~30%). Future projections by the models included in the Intergovernmental Panel on Climate Change (IPCC) suite (Miller et al., 2007) mostly indicate a strengthening of the NAO/AO in the future and thus a reduction of winter precipitation in parts of the Mediterranean area. It is therefore of interest to test model simulations of past precipitation in this region or simulations of past variations of the NAO. However, this requires a robust proxy-based reconstruction of Mediterranean winter precipitation, including lower-elevation locations.

The patterns of winter-precipitation changes in the Late Maunder Minimum also present clear divergences (not shown). The ECHO-G simulations present increased precipitation in the Late Maunder Minimum relative to the twentieth century in the west part of the domain, but in ERIK2 the precipitation anomalies are more marked in the south-western Mediterranean areas. In contrast, the CSM model indicates higher precipitation than present in the North East of the basin, and as discussed in the previous paragraph, the anomalies over the whole basin average to lower precipitation than in the twentieth century. The HadCM3 model produces higher precipitation than in the twentieth century mean almost over the entire Mediterranean domain, with the exception of the northwest fringes. This variability in the simulated winterprecipitation change is probably related to the representation of the storm tracks in the models and its response to changing external forcing. Moreover, because of the high internal variability at these spatial scales, the identification of a robust pattern of regional precipitation response may require a larger ensemble of simulations. By the same token, the comparison between a particular simulation with proxy-based reconstruction should also take into consideration the large spread among model responses and the large internal variability. It should be noted that other measures of hydrological stress, such as the PDSI, which includes the effects of temperature on soil moisture, tend to agree more strongly across models (Brewer et al., 2006).

Future studies should include ensembles of simulations with sufficient large size to identify the robust climate change signals above the regional internal climate noise. Gradual but continuous changes in the mean climate may be less or more

important than a sequence of extreme seasonal events. Climate modeling may help disentangle the relationship between mean climate changes and frequency of extreme events and, together with the analysis of past natural and historical archives (e.g. McCormick et al., 2012), may provide useful insights for the future consequences of regional climate change in the Mediterranean. Another important objective for the future is the joint evaluation of simulation and reconstructions for Europe, the Mediterranean, and the Middle East region. Regional models include a much better representation of topographic features, coast lines, and land cover, so that they can simulate the important atmospheric processes that occur at subregional scales in the Mediterranean basin also for the past. Several ongoing projects are currently contributing to produce regional simulations following this rationale. This is the case of the SPECT-more and Salva Sinobas projects (Spanish Ministries of Education and Environment) that target a comparison of the information from natural and documentary proxies with that provided from regional simulations with the MM5 model (Gómez-Navarro et al., 2010, 2011).

2.14 Data Assimilation with Paleo Data

With the advent of increasing quantities of proxy records for the Mediterranean, a new and potentially valuable approach to a comprehensive climate reconstruction for that area is possible. Central to this approach is the use of newly developed assimilation procedures that combine dynamic climate models and empirical information to find estimates for past climate that are consistent with both empirical findings and a dynamic understanding of the climate system. The benefit of using a model-based reconstruction of climate, constrained by assimilated empirical information, is that these simulations also provide dynamically consistent estimates of variables that cannot be directly derived from the proxy records. In a model-based reconstruction of climate, the use of empirical information is essential. Simulating the historic natural variability without data assimilation is impossible because of the chaotic nature of the climate system. In paleoclimatology, this is likely to be of high relevance for any area characterized by a high level of natural variability. Numerical weather forecasts and paleoclimatic simulations both use General Circulation Models (GCMs). However, assimilation methods developed for weather forecasting cannot be implemented in paleoclimatic models because the extent, temporal resolution, and type of empirical information available for the system state are fundamentally different. The quantity of data used in initializing weather-forecasting models is several orders of magnitude larger than that available for paleoclimates. In addition, the types of data available for paleoclimates are fundamentally different; among other crucial differences, paleoclimate data typically measure seasonal or annual climate signals rather than the instantaneous information used in weather-forecasting models. Moreover, the relation between the climatic state and paleoclimatic information is often indirect. But these problems can be overcome. New approaches to assimilate proxy data in GCMs have been developed (reviewed in Widmann et al., 2010). Here, we discuss two methods used to assimilate data on paleoclimatic timescales.

In ensemble techniques, the time changes in the system are estimated using a finite number of states obtained from an ensemble simulation performed with a model. The members of the ensemble have a different behavior because of different initial conditions, model parameters, and forcing, for example. Various ensemble techniques are available to perform data assimilation (Evensen, 1997; van Leeuwen, 2009). However, until recently, only a very simple one has been applied to study the climate of the past millennium (Collins, 2003; Goosse et al., 2006a,b, 2010a). First, small perturbations are applied to some estimate of the initial state of the system in order to generate an ensemble of about 100 initial conditions. From this set of initial conditions, short simulations are performed, generally of 1 year's duration. The results of all the simulations are then compared to the available observations. The best one (i.e., the one that displays the best agreement with data using a specified metric) is kept as the basis for the initial condition for the next group of simulations, and the procedure then continues until the end of the period of interest. By selecting this best ensemble member for each time interval, it is then possible to track the signal recorded in the proxies. This method is a degenerate particle filter in which only one ensemble member is kept rather than several. In the full particle filter, a weight is then attributed to each of those members according to its likelihood with regard to the available proxy records (van Leeuwen, 2009). From the ensemble of simulations and the weights, it is then easy to compute the (weighted) mean and the dispersion of the ensemble, providing an estimate of the state of the system and of the uncertainty on this estimate. Some experiments have been performed using a full particle filter, and the results suggest that this would lead to significant improvement as compared with the simpler technique applied in previous studies (Dubinkina et al., 2011; Goosse et al., 2012). Using the ensemble-member selection briefly described above, Goosse et al. (2010a) reconstructed large-scale temperature changes from 11 simulations performed over the past 600 years with the climate model of intermediate complexity LOVECLIM. The 11 simulations differ in some model parameters, the forcing applied as well as in some parameters of the data-assimilation technique. However, they are all constrained by the same set of 56 proxy series derived from a compilation by Mann et al. (2008) based on a screening procedure devoted to keep only the ones that are significantly correlated with instrumental time series over the years 1850-1995. The proxies are been decadally smoothed, so the model results have also been decadally smoothed before plotting them (Figure 2.22). As discussed in Goosse et al. (2010a), the quality of the reconstruction of past temperature changes using data assimilation depends on many elements, such as the uncertainties in the forcing, in the physics applied in the model, and in the data-assimilation technique itself. In addition, a crucial element is the amount and the quality of the proxy data that are used to constrain the model results in the region of interest. The set of 56 proxies selected in Goosse et al. (2010b) did not include any proxy from the Mediterranean region, so we should not expect to see particularly good results there. When the reconstruction of annual mean temperature is compared to independent thermometer observations over the period 1850-1995 (Brohan et al., 2006), a correlation of 0.62 is obtained. This is much less than for global mean or for Europe as a whole (0.82 and 0.86, respectively). In 2012, Goosse et al. used a full particle filter

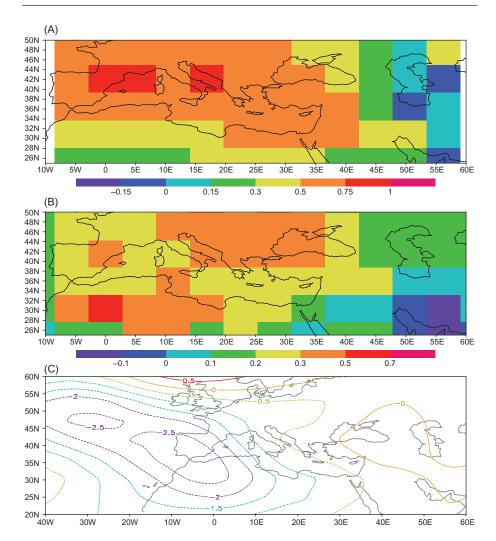


Figure 2.22 (A) Difference in growing season surface temperature (April to September, °C) between key periods of the Medieval Climate Anomaly (900–1050) and the Little Ice Age (1500–1650) in the reconstruction of Guiot et al. (2010), (B) in a simulation with the climate model assimilating the reconstruction of Guiot et al. (2010), and (C) the difference in summer mean geopotential height (m) between those two periods in the same simulation. (For interpretation of the references to color in this figure legend, the reader is referred to the web version of this book.)

to assimilate the spatial temperature reconstructions of Mann et al. (2009) and Guiot et al. (2010), which cover nearly the whole globe and Europe, respectively. This allows a much better representation of Mediterranean climate, as both reconstructions have a reasonably good skill at the scale of the basin. In particular, during the MCA (defined here as the years 900–1050), the Mediterranean summer temperature is particularly

high in the Guiot et al. (2010) reconstruction and in the simulation with data assimilation. In the model, in addition to the impact of the forcing, this is due to relatively high pressure over northern Europe and southeasterly winds coming from North Africa over the central Mediterranean Sea (Figure 2.22). A next step will be to investigate the precipitation anomalies associated with such changes in the circulation.

An alternative method to the ensemble approach is the assimilation of statistical reconstructions of large-scale atmospheric circulation. These are based on a statistical upscaling of available early instrumental and proxy data, which is in contrast to the ensemble method discussed in the previous section, in which empirical data are directly assimilated. Using statistical relationships between the local data and large-scale atmospheric circulation obtained from spatially complete fields, which are available for large parts of the twentieth century, a statistical reconstruction of the past atmospheric circulation can be made. In this section, we describe a method that uses artificial forcings to the climate model to keep the simulated states close to the target patterns. This approach was first suggested by von Storch et al. (2000), with the exception that the construction of the forcings of the method discussed here is different. These forcings result in large-perturbation growth when used as tendency perturbations. The forcings are referred to as forcing singular vectors (FSV) (Barkmeijer et al., 2003) and relate to sensitive structures in the model tendencies. An extensive and more technical discussion of this approach can be found in Barkmeijer et al. (2003) and van der Schrier and Barkmeijer (2005). This method has been used in several paleoclimatic studies (van der Schrier and Barkemijer, 2005, 2007; van der Schrier et al., 2007; Luterbacher et al., 2010). Here, we show results of van der Schrier and Barkmeijer (2005), focused exclusively on the Mediterranean area. In this study, the averaged atmospheric circulation over the North Atlantic sector for the period 1790-1820 is assimilated, one of the cold spells in the LIA. A statistical reconstruction of winter atmospheric circulation is assimilated in the model; the model evolves freely in the remaining seasons. Figure 2.23 shows that there is a compelling similarity between reconstructed temperatures for this period, based on available early instrumental and documentary data (Luterbacher et al., 2004) and simulated temperatures for both the winter and summer season. The model results indicate that summer warming in the central and eastern Mediterranean region coincides with greatly reduced summer precipitation.

It is interesting that the model assimilates only the winter atmospheric circulation, the summer temperature signal over the Mediterranean apparently depends largely on the preceding winter. Model data indicate that the conservative nature of boundary conditions, like soil moisture and SSTs, carry the winter signal into the summer season. In the central Mediterranean, winter precipitation is up to 70% lower because of the advection of cold and dry continental air. In the eastern part of the Mediterranean area, advection of air from southwesterly directions increases the winter temperatures. The result is that SSTs in the eastern Mediterranean increase and that bottom moisture in the central and eastern Mediterranean are below normal for the winter season. The increasing number of proxy records available for the Mediterranean region makes it possible now to perform a comprehensive reconstruction of climate for that region using a modeling approach. Central to this approach would be newly

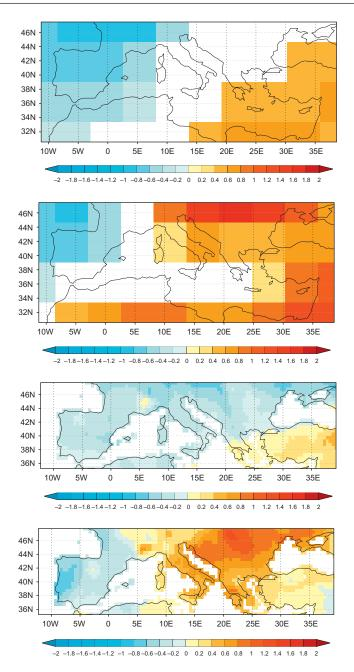


Figure 2.23 Difference in 2 m temperature (in °C) for the 1790–1820 period with respect to the 1961–1990 normal period. The left panels show model results, the right panels show results from a statistical reconstruction (Luterbacher et al., 2004) based on available early instrumental and documentary data. The upper panels show results from winter (DJF), the lower panels refer to summer (JJA). Temperature changes in the model results are significant at the 95% level. (For interpretation of the references to color in this figure legend, the reader is referred to the web version of this book.)

developed assimilation tools that ensure that the model results reproduce the empirical knowledge for that region and are dynamically consistent estimates of climate as well. In this contribution, two alternative methods are discussed. One is based on an ensemble approach and has the proxy records directly as input. The other method is based on a technique in which an artificial forcing to the model is calculated. Both approaches give satisfactory results on a large scale, including the Mediterranean area. However, much more detailed analysis could be obtained if a compilation of proxy records specifically devoted to study the Mediterranean surroundings were used in the data-assimilation procedure. The different sections of this chapter illustrate that many proxy time series are available for such a purpose and that the exercise would be very valuable. The wealth of proxy-climate data from the region as presented in this study and the use of data assimilation in climate models opens new opportunities in reconstructing climate and in assessing the quality of the reconstruction. When assimilating data in a climate model, with data specifically targeted to provide a Mediterranean climate reconstruction, an independent set of proxy records can be used to assess the quality of the model-based reconstruction. For instance, using atmospheric circulation or a selection of (proxy) temperature records as input for the data assimilation, the resulting model-based climate reconstruction could then be compared to early observations of SSTs or reconstructions of sea-level variations. Drought variations in the model could be compared to the frequency of reconstructed wildfires; the models produce growing degree days or moisture stresses that relate to a host of biological indicators. Finally, the statistics of paleofloods and storminess in the model-based reconstruction could be related to proxy-based reconstructions. These different comparisons make clear in what aspects of the climate system the data assimilation produces reliable results and in which aspects it performs poorly.

2.15 Conclusions and Outlook

This chapter reviewed the availability and potential of terrestrial and marine archives from the Mediterranean to provide important climate information for the last 2k years. An overview with the locations of marine and terrestrial proxies with seasonal to multidecadal resolution covering at least the last 600 years is presented in Figure 2.24. There is a lot of paleoclimate information available, though the length of the proxies varies, proxies reflect different climate information (e.g., temperature, precipitation, sea-level changes, pH, seawater temperature, and water-mass circulation), and proxies may record climate conditions at different times of the year.

Combining information from natural archives, documentary and instrumental data with evidence of past human activity obtained from historical, paleoecological, and archaeological records is of major relevance for our understanding of climate sensitivity, environmental response, ecological processes, and human impact. As has been shown above, temporally and spatially high-resolution climate information from marine archives is still limited. However, different archives (for instance, shallow-and deep-water corals) will provide future seawater temperature estimates, the nutrient content, the pH, and the variations in the water-mass circulation for the last 2k

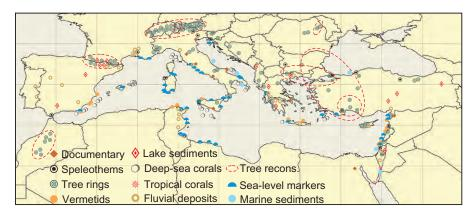


Figure 2.24 Marine and terrestrial proxies (time series and sampling locations; pollen data are provided in Figure 2.16) from the Mediterranean with seasonal to multidecadal resolution covering the last at least 600 years (except for the Red Sea corals). Note that the length of the proxies varies, proxies reflect different climate information (temperature, precipitation, sea-level changes, pH, sea water temperature, water mass circulation, etc.) and proxies may record climate conditions at different times of the year. See text for details. (For interpretation of the references to color in this figure legend, the reader is referred to the web version of this book.)

years for different regions, yet on discontinuous time intervals. New approaches and strategies in the field focusing on sedimentary setting, such as deltaic or lagoon sedimentary environments, need to be explored not only because they allow high temporal resolution studies but also to investigate land-ocean interactions. Marine records combining marine and terrestrial proxies should also be encouraged because they can help improve chronology by testing the synchronicity of proxy events in land and ocean archives. Future research work should put efforts into increasing historical and paleodata coverage to better document trends and variability of the southern and eastern Mediterranean climate, in particular in northern Africa and the Levant regions, where data are sorely missing (e.g. PAGES 2k network http://www.pagesigbp.org/workinggroups/2k-network; Kaniewski et al., 2010, 2011a,b, 2012; Finne et al. 2011 and references therein). Water isotopes of paleoprecipitation derived from multiple archives at the same location should improve our understanding of how environmental factors are affecting the incorporation of proxies in their carrier phase. The use of atmospheric circulation models implemented with water-stable isotopes is a complementary approach to better understand how the climatic signal (e.g., stable isotopic composition of precipitations) is recorded by multiple archives (e.g., ice, speleothems, lacustrine ostracods, and tree rings). Simulation of water isotopes by GCM can also be used to evaluate present-day spatial and seasonal variability of different timescales, as well as their capacity to simulate changes in the past (Risi et al., 2010). Regarding the strategy in the field, coastal sediments from deltas and lagoons should be explored more than they have been in the past, as they provide continuous and expanded records for resolving climatic and environmental changes at decadal

timescales and can potentially yield a wealth of new data to link continental and marine environmental changes induced by physical forcings in the coastal zone.

We also discussed the limitations of proxies to sufficiently reconstruct the full range of natural climate variability, including interannual to multicentennial variations. We focused on dating uncertainties, distinguished climatic and nonclimatic influences, and addressed seasonality effects in proxy records and sources of uncertainties in reconstructions. We highlighted the need to study the different proxy archives in an integrative way, and we discussed the importance for multiproxy studies to disentangle the complex relationships between climate, land use, sealevel changes, human interactions, fire, vegetation, and forests. Paleoecological evidence showed that the Mediterranean region has been profoundly altered by human activities since prior to the expansion of the Roman Empire ~2k years ago up to the present. Comparison with previous interglacials shows that the late-Holocene expansion of sclerophyllous taxa is unusual (Tzedakis, 2007), and therefore, together with Holocene high-resolution multiproxy evidence (Colombaroli et al., 2007), clearly points to an anthropogenic forcing. Nonetheless, Mediterranean vegetation would certainly have been influenced by climatic variations as well as human impact during the past two millennia.

Mediterranean water availability, in particular, is arguably of great importance to societies and ecosystems. However, our understanding of variations in hydroclimatology (including short-duration and extensive drought and flood periods) across the Mediterranean is still limited because only a small number of well-dated high-temporal-resolution proxies are available unevenly distributed over the Mediterranean area. In this context, we highlighted the importance of identifying and characterizing historical extreme events that have severely stressed human or natural systems (e.g., the onset, duration, frequency, and intensity of droughts and floods). We reported on the variability of those extremes, the identification of the space and timescales that are resolved in the different Mediterranean paleorecords with associated uncertainties, and established a common framework for a comparison of paleo and modern estimates of mean and extreme climate, including relatively rapid shifts.

Based on current knowledge, it is too preliminary to draw detailed conclusions on spatiotemporal high-resolution climate behavior over the entire Mediterranean covering the last 2k years (for two reviews trying to address aspects of the Roman world, see McCormick et al., 2012; Manning n.d.). In southern Spain, varve-based evidence indicates that the most humid period during the last 4k years occurred during the Iberian–Roman ages (2.5–1.6ka BP, 550 BC–AD 350) followed by an arid interval during the Roman Imperial Epoch (190 BC to AD 150). The first six centuries AD included some of the most intense and long-lasting droughts of the late Holocene in the Middle Eastern region. High-resolution paleolimnological data from northern Spain show good intersite coherence and indicate lower water levels and higher salinities synchronous with the MCA and generally more humid conditions during the LIA (Roberts et al., 2012). This pattern is in agreement with other lake, marine, and treering records from Iberia and Morocco. In contrast, lake and partly speleothem evidence from Turkey shows an opposite pattern of a wet MCA and a dry LIA. This is supported by cross-correlations of decadal-average proxy-climate data for different

lake records, as well as by lower-resolution marine and lake data from the eastern Mediterranean area. An east-west bipolar climate seesaw therefore appears to have operated in the Mediterranean for the last 1.1k years (Roberts et al., 2012, and references therein). Thus, there appears to be generally good agreement between the records from Anatolia, Greece, and the Middle East for the period between ~AD 800 and 1750, indicating generally wetter climatic conditions around AD 1200 and somewhat drier conditions afterward.

Currently, only scattered proxy information is available from natural archives that provide highly temporally resolved information of land- and sea-temperature variations covering the last 2k years. Several lake reconstructions based on geochemical and biological analyses indicate that in the Pyrenees the warmest winters occurred during the Roman Warm Period (2.7–2.4ka BP), around AD 450 and at the start of the MCA ~AD 900. Tree-ring data suggest that summer temperatures in the Pyrenees were warm in the fourteenth and fifteenth centuries and within the twentieth century, separated by a prolonged cooling from ~1450 to 1850.

We showed the importance of proxy-reconstructed paleoclimate records and climate-model comparisons that allow for the evaluation of climate transitions through the analysis of forcing and feedback mechanisms in past climate changes. We highlighted the use of paleomodels to evaluate paleoclimate reconstructions in order to narrow the range of climate-sensitivity estimates and show how models can be used to assimilate proxies. However, based on the current evidence from the different proxy archives, we are still far away from quantifying variations in the hydrological cycle/temperature changes at different time and space scales and from understanding the underlying mechanisms responsible for the observed changes over the last 2k years.

The review of Mediterranean paleoclimatic evidence from the last 2k years is a first contribution to the efforts of the Euro-Med 2k regional group, which will not only cover the Mediterranean region but also encompass the greater European area (Luterbacher et al., 2011, in preparation). PAGES (Past Global Changes) has developed the "Regional 2k Network" (http://www.pages-igbp.org/workinggroups/2knetwork) with the aim of obtaining detailed climate reconstructions of the last 2k years from all over the globe. This 2k Network consists of nine regional working groups, covering the ocean and each of the continents and their adjacent ocean regions. One review for the Southern Hemisphere is already available (Neukom and Gergis, 2011). The central focus of each regional group is spatiotemporal quantitative reconstruction and dynamic interpretation of the climate of the last 2k years based on information from natural archives, documentary sources, and instrumental measurements. Sophisticated methods including Bayesian hierarchical modeling will be applied; they assimilate both proxy and instrumental data to estimate the probability distribution of all parameters and the climate field through time on a regular spatial grid (Tingley and Huybers, 2010a,b). A better understanding of the strengths and weaknesses of reconstruction procedures and the behavior of different climate proxies will be essential and will reduce uncertainties and biases. The output will include an estimate of the full covariance structure of the temperature and hydrological reconstructions over Europe, the Mediterranean, and the Middle East, as well as diagnostic measures that indicate

the utility of the different proxy time series for successful reconstruction. More detailed climate field reconstructions will provide the crucial understanding and benefit studies of future climate, particularly those focusing on the regional level (PAGES, 2009). Spatial field reconstructions provide insight into the mechanisms or forcings underlying observed climate variability and are particularly important in comparison with AOGCM integrations. The ultimate aim is to bring these regional groups together to publish a global-scale synthesis of the last 2k years. Their patterns will be combined with transient paleo runs from models of different complexity and resolution. One important objective for the future is also to evaluate whether global, continental, and regional climate simulations are consistent with proxy-derived reconstructions for Europe, the Mediterranean, and the Middle East. The last 2k years include several interesting climate periods in the Mediterranean basin, such as the Roman Optimum, the MCA, the LIA, and the present warm period. Climate simulations with global ocean-atmosphere models are now long enough to cover the past few millennia, permitting a reasonable comparison with proxy-based climate reconstructions in order to benchmark the models. Regional models include a much better representation of topographic features, coastlines, and land cover, so they can simulate the important atmospheric processes that occur at subregional scales in the Mediterranean basin also for the past. Further, mechanistic modeling of proxies is of importance to decode proxies (Hughes et al., 2010) if they are used in the inverse mode. This approach is also a good way to work with multiproxies (Guiot et al., 2009).

Acknowledgments

Work on the ships' log books was funded by a Mediterranean Climate Variability and Predictability (MedCLIVAR) Exchange Grant awarded to Maria del Carmen Alvarez-Castro (ref. EG/2175) and by the project "Caracterización del clima de la península ibérica durante elperiodo 1750-1850" funded by the Spanish "Ministerio de Medio Ambiente, Medio Rural y Marino" under contract no. 200800050083542. We thank the SNSF (NCCR-Climate) and the EU project Millennium (017008) for funding parts of that work. T. Felis acknowledges funding by Deutsche Forschungsgemeinschaft (DFG) through the DFG-Research Center/Cluster of Excellence "The Ocean in the Earth System" at the University of Bremen. S. Silenzi was supported by the VECTOR project funded by the Italian Ministry of Education, University, and Research. P. Montagna acknowledges financial support from the Marie Curie International Outgoing Fellowship. The part on Vegetation, Land Use, and Fire History in Mediterranean Ecosystems was supported by the Swiss National Science Foundation (SNSF; grant nos. WT 3100A0-102272 and PP00P2-114886) and is a contribution to the ongoing work of the Global Palaeofire Working Group (GPWG) of the International Geosphere-Biosphere (IGBP) Cross-Project Initiative on Fire. The GPWG is supported by the University of Utah, Utah Museum of Natural History (UMNH), and the UK Natural Environment Research Council's QUEST (Quantifying Uncertainty in the Earth System) program. Data compilation and analysis were supported by the UMNH (M.J.P.), and we thank Sandy Harrison and the QUEST-Deglaciation and QUEST-Desire project for GPWG funding support. Data compilation and site analysis have also been supported by the MEditerranean Fire Synthesis (MEFIS) program founded by the Centre Nationale de la Recherche Scientifique (CNRS) and the Université de Franche-Comté (B.V.). Many thanks also to Warren Eastwood, Becky Turner, and Ann England for Nar pollen and microcharcoal data. We thank F. Joos (University of Bern) and Simon Tett (presently at the University of Edinburgh, and formerly at the UK Hadley Centre, where the simulations were conducted) for kindly providing the output of the CSM and HadCM3 models, respectively. H. Goosse is a Research Associate with the Fonds National de la Recherche Scientifique (Belgium) and is supported by the Belgian Federal Science Policy. J. Luterbacher, J. Werner, and E. Zorita also acknowledge support from the DFG Project PRIME1 and 2 (PRecipitation In the past Millennium in Europe; PRecipitation In past Millennia in Europe- extension back to Roman times, grant nos. LU1608/1-1, AOBJ: 568460; ZO -133/6-1; LU1608/1-2, ZO -133/6-2) within the Priority Program Integrierte Analyse zwischeneiszeitlicher Klimadynamik (INTERDYNAMIK). J. Luterbacher, E. Garcia-Bustamante, R. Glaser, S. Vogt, and D. Riemann also acknowledge support from the DFG Project, "Historical Climatology of the Middle East based on Arabic sources back to AD 800" (grant nos. GL 358/8-1 and LU 1608/2-1 AOBJ 575150). E. Xoplaki and J. Luterbacher acknowledge support by the EU Sixth Framework Programme (FP6) integrated project CIRCE (grant no. NO036961) and from the EU FP7 project Assessing Climate Impacts on the Quantity and quality of WAter (ACQWA; grant no. NO212250). G. Benito acknowledges funding by the Spanish Ministry of Science and Innovation (CICYT) projects GL2008-06474-CO2-01 and CGL2011-29176 on "Flood hazards in Mediterranean rivers in the context of climate variability and environmental change" and Action the bi-lateral Spanish-Portuguese commission PT2009-0162. The authors would like to thank the scientists who made all their data sets available. We thank our colleagues and data contributors to the Global Charcoal Database. We also thank Joel Guiot and Danny McCarroll for careful reviews and important input. Jessica Schermuly is acknowledged for editing the manuscript. We thank F. Babst for developing Figure 2.4 and I. Dorado Linan and T. Levanic for comments and discussion.

References

- Affolter, P., Büntgen, U., Esper, J., Rigling, A., Weber, P., Luterbacher, J., et al., 2010. Inner Alpine conifer response to 20th century drought swings. Eur. J. Forest Res. 129, 289–298.
- Akcer On, S., 2011. Late Holocene Climatic Records of Kucukcekmece Lagoon, Yenicaga, Uludag Glacial and Bafa Lakes (Western Turkey). Doctoral Dissertation. Istanbul Technical University, EMCOL and Eurasia Institute of Earth Sciences, Istanbul, p. 178.
- Akkemik, Ü., Aras, A., 2005. Reconstruction (1689–1994 AD) of April–August precipitation in the southern part of central Turkey. Int. J. Climatol. 25, 537–548.
- Akkemik, Ü., Dağdeviren, N., Aras, A., 2005. A preliminary reconstruction (AD 1635–2000) of spring precipitation using oak tree rings in the western Black Sea region of Turkey. Int. J. Biometeorol. 49, 297–302.

- Akkemik, Ü., D'Arrigo, R., Cherubini, P., Köse, N., Jocoby, G.C., 2008. Tree-ring reconstructions of precipitation and streamflow for north-western Turkey. Int. J. Climatol. 28, 173–183.
- Allan, R.J., Brohan, P., Compo, G.P., Stone, R., Luterbacher, J., Brönnimann, S., 2011. The International Atmospheric Circulation Reconstructions over the Earth (ACRE) initiative. Bull. Am. Meteorol. Soc. doi: 10.1175/2011BAMS3218.1.
- Allen, J.R.M., Huntley, B., Watts, W.A., 1996. The vegetation and climate of northwest Iberia over the last 14 000 yrs. J. Quat. Sci. 11, 125–147.
- Allen, H.D., 2001. Mediterranean Ecogeography. Pearson Education, Harlow.
- Alvarez-Castro, M.C., 2008. The Climate of the Mediterranean Sea during the Maunder Minimum from Old Royal Navy Logbooks. Grant Report EG/2175. European Science Foundation.
- Ammann, C.M., Joos, F., Schimel, D.S., Otto-Bliesner, B.L., Tomas, R.A., 2007. Solar influence on climate during the past millennium: results from transient simulations with the NCAR Climate System Model. Proc. Natl. Acad. Sci. USA 104, 3713–3718.
- Andreu, L., Gutiérrez, E., Macias, M., Ribas, M., Bosch, O., Camarero, J.J., 2007. Climate increases regional tree-growth variability in Iberian pine forests. Global Change Biol. 13, 804–815.
- Andreu, L., Planells, O., Gutiérrez, E., Heele, G., Schleser, G.H., 2008. Climatic significance of tree-ring width and δ^{13} C in a Spanish pine forest network. Tellus 60B, 771–781.
- Antonioli, F., Chemello, R., Improta, S., Riggio, S., 1999. Dendropoma lower intertidal reef formations and their palaeoclimatological significance, NW Sicily. Mar. Geol. 161, 155–170.
- Antonioli, F., Silenzi, S., Gabellini, M., Mucedda, M., 2003. High resolution climate trend over the last 1000 years from a stalagmite in Sardinia (Italy). Quat. Nova 7, 1–5.
- Antonioli, F., Anzidei, M., Lambeck, K., Auriemma, R., Gaddi, D., Furlani, S., et al., 2007. Sea-level change during the Holocene in Sardinia and in the northeastern Adriatic (central Mediterranean Sea) from archaeological and geomorphological data. Quat. Sci. Rev. 26, 2463–2486.
- Anzidei, M., Antonioli, F., Benini, A., Lambeck, K., Sivan, D., Serpelloni, E., et al., 2011a. Sea level change and vertical land movements since the last two millennia along the coasts of southwestern Turkey and Israel. Quat. Int. 232, 13–20.
- Anzidei, M., Antonioli, F., Lambeck, K., Benini, A., Soussi, M., Lakhdar, R., 2011b. New insights on the relative sea level change during Holocene along the coasts of Tunisia and western Libya from archaeological and geomorphological markers. Quat. Int. 232, 5–12.
- Arnaud-Fassetta, G., 2002. Geomorphological records of a "flood dominated regime" in the Rhône Delta (France) between the 1st century BC and the 2nd century AD. What correlations with the catchment palaeohydrology? Geodin. Acta 15 (2), 79–92.
- Arnaud-Fassetta, G., Landuré, C., 2003. Hydroclimatic hazards, vulnerability of societies and fluvial risk in the Rhone Delta (Mediterranean France) from the Greek period to the Early Middle Ages. In: Fouache, E. (Ed.), The Mediterranean World Environment and History. Elsevier, Paris, pp. 51–76.
- Arnaud-Fassetta, G., Carcaud, N., Castanet, C., Salvador, P.-G., 2010. Fluviatile palaeoenvironments in archaeological context: geographical position, methodological approach and global change—hydrological risk issues. Quat. Int. 216, 93–117.
- Atherden, M.A., Hall, J.A., 1999. Human impact on vegetation in the White Mountains of Crete since AD 500. Holocene 9, 183–193.
- Auriemma, R., Solinas, E., 2009. Archaeological sites as sea level change markers: a review. Quat. Int. 206, 134–146.

- Baker, A., Bradley, C., 2010. Modern stalagmite δ^{18} O: instrumental calibration and forward modeling. Global Planet. Change 71, 201–206.
- Barboni, D., Harrison, S.P., Bartlein, P.J., Jalut, G., New, M., Prentice, I.C., et al., 2004. Relationships between plant traits and climate in the Mediterranean region: an analysis based on pollen data. J. Veg. Sci. 15, 635–646.
- Bard, E., Hamelin, B., Arnold, M., Montaggioni, L., Cabioch, G., Faure, G., et al., 1996. Deglacial sea-level record from Tahiti corals and the timing of global meltwater discharge. Nature 382, 241–244.
- Bard, E., Raisbeck, G., Yiou, F., Jouzel, J., 2000. Solar irradiance during the last 1200 years based on cosmogenic nuclides. Tellus 52B, 985–992.
- Barker, P.A., Roberts, N., Lamb, H.F., van der Kaars, S., Benkaddour, A., 1994. Interpretation of lakelevel change from diatom life form in Lake Sidi Ali, Morocco. J. Palaeolimnol. 12, 223–234.
- Barkmeijer, J., Iversen, T., Palmer, T.N., 2003. Forcing singular vectors and other sensitive model structures. Q. J. R. Meteorol. Soc. 129, 2401–2423.
- Bar-Matthews, M., Ayalon, A., Matthews, A., Sass, E., Halicz, L., 1996. Carbon and oxygen isotope study of the active water–carbonate system in a karstic Mediterranean cave: implications for palaeoclimate research in semiarid regions. Geochim. Cosmochim. Acta 60, 337–347.
- Bar-Matthews, M., Ayalon, A., Gilmour, M., Matthews, A., Hawkesworth, C.J., 2003. Sealand oxygen isotopic relationships from planktonic foraminifera and speleothems in the Eastern Mediterranean region and their implication for palaeorainfall during interglacial intervals. Geochim. Cosmochim. Acta 67, 3181–3199.
- Barriendos, M., Llasat, M.C., 2003. The case of the "Maldá" anomaly in the Western Mediterranean Basin (AD 1760–1800): an example of a strong climatic variability. Clim. Change 61, 191–216.
- Barriendos, M., Martín Vide, J., 1998. Secular climatic oscillations as indicated by catastrophic floods in the Spanish Mediterranean coastal area (14th–19th Centuries). Clim. Change 38, 473–491.
- Barrier, E., Chamot-Rooke, N., Giordano, G., 2004. Geodynamic Map of the Mediterranean, Commission for the Map of the World. Commission de la Carte Géologique du Monde (CCGM), Florence and Paris.
- Battipaglia, G., Frank, D., Büntgen, U., Dobrovolný, P., Brázdil, R., Pfister, C., Esper, J., 2010. Five centuries of Central European temperature extremes reconstructed from treering density and documentary evidence. Global Planet. Change 72, 182–191.
- Beach, T.P., Luzzadder-Beach, S., 2008. Geoarchaeology and aggradation around Kinet Höyük, an archaeological mound in the Eastern Mediterranean, Turkey. Geomorphology 101, 416–428.
- Beaudouin, C., Suc, J-P., Escarguel, G., Arnaud, M., Charmasson, S., 2007. The significance of pollen signal in present-day marine terrigenous sediments: the example of the Gulf of Lions (western Mediterranean Sea). Geobios 40, 159–172.
- Benito, G., Sopeña, A., Sánchez-Moya, Y., Machado, M.J., Pérez-Gonzalez, A., 2003a. Palaeoflood record of the Tagus River (Central Spain) during the Late Pleistocene and Holocene. Quat. Sci. Rev. 22, 1737–1756.
- Benito, G., Diez-Herrero, A., de Villalta, M.F., 2003b. Magnitude and frequency of flooding in the Tagus basin (Central Spain) over the last millennium. Clim. Change 58, 171–192.
- Benito, G., Thorndycraft, V.R., Rico, M., Sánchez-Moya, Y., Sopeña, A., 2008. Palaeoflood and floodplain records from Spain: evidence for long-term climate variability and environmental changes. Geomorphology 101, 68–77.
- Benvenuti, M., Mariotti Lippi, M., Pallecchi, P., Sagri, M., 2006. Late-Holocene catastrophic floods in the terminal Arno River (Pisa, Central Italy) from the story of a Roman riverine harbour. Holocene 16, 863–876.

- Berger, J.F., 2003. Les facteurs de l'érosion: modes d'analyse et conceptualisation des processus (Chapter 3). Les étapes de la morphogenèse holocène dans le sud de la France (Chapter 4). In: Van der Leeuw, S., Favory, F., Fiches, J.-L. (Eds.), Archéologie et Systèmes Socio-environnementaux. Études Multiscalaires sur la vallée du Rhône dans le Programme Archaeomedes. CNRS Editions, Sophia-Antipolis, pp. 43–161.
- Berger, A., Loutre, M.F., 1991. Insolation values for the climate of the last 10 million years. Quat. Sci. Rev. 10, 297–317.
- Birks, H.J.B., Birks, H.H., 1980. Quaternary Palaeoecology. Edward Arnold, London.
- Black, E., 2011. The influence of the North Atlantic Oscillation and European circulation regimes on the daily to interannual variability of winter precipitation in Israel. Int. J. Climatol. doi: 10.1002/joc.2383.
- Bookman, R., Enzel, Y., Agnon, A., Stein, M., 2004. Late Holocene lake-levels of the Dead Sea. Bull. Geol. Soc. Am. 116, 555–571.
- Bordon, A., Peyron, O., Lezine, A.M., Brewer, S., Fouache, E., 2009. Pollen-inferred Late-Glacial and Holocene climate in southern Balkans (Lake Maliq). Quat. Int. 200, 19–30.
- Bottema, S., 1980. On the history of the walnut (*Juglans regia*, L.) in southeastern Europe. Acta Bot. Neerlandica 29 (5/6), 343–349.
- Brázdil, R., Dobrovolny, P., Luterbacher, J., Moberg, A., Pfister, C., Wheeler, D., et al., 2010. European climate of the past 500 years: new challenges for historical climatology. Clim. Change 101, 7–40. doi: 10.1007/s10584-009-9783-z.
- Brewer, S., Alleaume, S., Guiot, J., Nicault, A., 2006. Historical droughts in Mediterranean regions during the last 500 years: a data/model approach. Clim. Past 2, 771–800.
- Brewer, S., Guiot, J., Barboni, D., 2007. Pollen data as climate proxies In: Elias, S. (Ed.), Encyclopedia of Quaternary Sciences, Vol. 3. Elsevier, Oxford, pp. 2498–2510.
- Brohan, P., Kennedy, J.J., Harris, I., Tett, S.F.B., Jones, P.D., 2006. Uncertainty estimates in regional and global observed temperature changes: a new data set from 1850. J. Geophys. Res. 111 (D12), D12106.
- Büntgen, U., Esper, J., Frank, D.C., Nicolussi, K., Schmidhalter, M., 2005. A 1052-year treering proxy for Alpine summer temperatures. Clim. Dyn. 25, 141–153.
- Büntgen, U., Frank, D.C., Nievergelt, D., Esper, J., 2006. Summer temperature variations in the European Alps, AD 755–2004. J. Clim. 19, 5606–5623.
- Büntgen, U., Frank, D.C., Kaczka, R.J., Verstege, A., Zwijacz-Kozica, T., Esper, J., 2007. Growth/climate response of a multi-species tree-ring network in the Western Carpathian Tatra Mountains, Poland and Slovakia. Tree Physiol. 27, 689–702.
- Büntgen, U., Frank, D.C., Grudd, H., Esper, J., 2008. Long-term summer temperature variations in the Pyrenees. Clim. Dyn. 31, 615–631.
- Büntgen, U., Frank, D., Carrer, M., Urbinati, C., Esper, J., 2009. Improving Alpine summer temperature reconstructions by increasing sample size. Trace 7, 36–43.
- Büntgen, U., Franke, J., Frank, D., Wilson, R., Gonzales-Rouco, F., Esper, J., 2010a. Assessing the spatial signature of European climate reconstructions. Clim. Res. 41, 125–130.
- Büntgen, U., Frank, D., Trouet, V., Esper, J., 2010b. Diverse climate sensitivity of Mediterranean tree-ring width and density. Trees, Struct. Funct. 24, 261–273.
- Büntgen, U., Tegel, W., Nicolussi, K., McCormick, M., Frank, D., Trouet, V., et al., 2011. 2500 Years of European climate variability and human susceptibility. Science 331, 578–582. doi: 10.1126/science.1197175.
- Butzer, K.W., 1980. Holocene alluvial sequences: problems of dating and correlation. In: Cullingford, R.A., Davidson, D.A., Lewin, J. (Eds.), Timescales in Geomorphology. John Wiley, Chichester, pp. 131–142.

- Butzer, K.W., Butzer, E.K., Mateu, J.F., Kraus, P., 1985. Irrigation agrosystems in Eastern Spain: Roman or Islamic origins? Ann. Assoc. Am. Geogr. 75, 495–522.
- Calvo, M., Templado, J., Oliverio, M., Machordom, M., 2009. Hidden Mediterranean biodiversity: molecular evidence for a cryptic species complex within the reef building vermetid gastropod *Dendropoma petraeum* (Mollusca: Caenogastropoda). Biol. J. Linn. Soc. 96, 898–912.
- Camarero, J.J., Gutiérrez, E., 2004. Pace and pattern of recent treeline dynamics: response of ecotones to climatic variability in the Spanish Pyrenees. Clim. Change 63, 181–200.
- Camarero, J.J., Guerrero-Campo, J., Gutiérrez, E., 1998. Tree-ring growth and structure of *Pinus uncinata* and *Pinus sylvestris* in the Central Spanish Pyrenees. Arct. Alp. Res 30, 1–10.
- Camarero, J.J, Gutiérrez, E., Fortin, M.J., Ribbens, E., 2005. Spatial patterns of tree recruitment in a relict population of *Pinus uncinata*: forest expansion through stratified diffusion. J. Biogeogr. 32, 1979–1992.
- Camuffo, D., 2002. History of the long series of daily temperature in Padova (1725-1998). Clim. Change 53, 7–75.
- Camuffo, D., Enzi, S., 1995. The analysis of two bi-millenary series: Tiber and Po River Floods In: Jones, P.D. Bradley, R.S. Jouzel, J. (Eds.), Climatic Variations and Forcing Mechanisms of the Last 2000 years. NATO ASI Series, Series I: Global Environmental Change, vol. 41. Springer, Stuttgart, pp. 433–450.
- Camuffo, D., Bertolin, C., Jones, P.D., Cornes, R., Garnier, E., 2010a. The earliest daily barometric pressure readings in Italy: Pisa AD 1657–1658 and Modena AD 1694, and the weather over Europe. Holocene 20, 1–13. doi: 10.1177/0959683609351900.
- Camuffo, D., Bertolin, C., Barriendos, M., Dominguez-Castro, F., Cocheo, C., Enzi, S., et al., 2010b. 500-year temperature reconstruction in the Mediterranean Basin by means of documentary data and instrumental observations. Clim. Change 101, 169–199. doi: 10.1007/s10584-010-9815-8.
- Carrer, M., Nola, P., Motta, R., Urbinati, C., 2010. Contrasting tree-ring growth to climate responses of *Abies alba* toward the southern limit of its distribution area. Oikos 119, 1515–1525. doi: 10.1111/j.1600-0706.2010.18293.
- Carrion, J.S., Sanchez-Gomez, P., Mota, J.F., Yll, R., Chain, C., 2003. Holocene vegetation dynamics, fire and grazing in the Sierra de Gador, southern Spain. Holocene 13, 839–849.
- Carrion, J.S., Fuentes, N., Gonzalez-Samperiz, P., Quirante, L.S., Finlayson, J.C., Fernandez, S., et al., 2007. Holocene environmental change in a montane region of southern Europe with a long history of human settlement. Quat. Sci. Rev. 26, 1455–1475.
- Carrion, Y., Ntinou, M., Badal, E., 2010a. *Olea europaea* L. in the North Mediterranean Basin during the Pleniglacial and the Early–Middle Holocene. Quat. Sci. Rev. 29, 952–968. doi: 10.1016/j.quascirev.2009.12.015.
- Carrion, J.S., Fernandez, S., Jimenez-Moreno, G., Fauquette, S., Gil-Romera, G., Gonzalez-Samperiz, P., et al., 2010b. The historical origins of aridity and vegetation degradation in southeastern Spain. J. Arid Environ. 74, 731–736.
- Carslaw, H.S., Jaeger, J.E., 1959. Conduction of Heat in Solids. Oxford University Press, Oxford.
- Casana, J., 2008. Mediterranean valleys revisited: linking soil erosion, land use and climate variability in the Northern Levant. Geomorphology 101, 429–442.
- Çetin, S.C., Karaca, A., Haktanir, K., Yildiz, H., 2007. Global attention to turkey due to desertification. Environ. Monitor. Assess. 128 (1–3), 489–493.
- Cheddadi, R., Lamb, H.F., Guiot, J., van der Kaars, S., 1998. Holocene climatic change in Morocco: a quantitative reconstruction from pollen data. Clim. Dyn. 14, 883–890.

- Cheddadi, R., Bar-Hen, A., 2009. Spatial gradient of temperature and potential vegetation feedback across Europe during the late Quaternary. Clim. Dyn. 32, 371–379.
- Cheng, H., Fleitmann, D., Edwards, R.L., Burns, S.J., Matter, A., 2009. Timing and structure of the 8.2 kyr BP event inferred from delta O-18 records of stalagmites from China, Oman, and Brazil. Geology 37, 1007–1010. doi: 10.1130/G30126a.1.
- Cleveland, W.S., Devlin, S.J., 1988. Locally-weighted regression: an approach to regression analysis by local fitting. J. Am. Stat. Assoc. 83, 596–610.
- Collins, M., 2003. Quantitative use of palaeo-proxy data in global circulation models. Geophys. Res. Abstr. 5, 1–14.
- Colombaroli, D., Marchetto, A., Tinner, W., 2007. Long-term interactions between Mediterranean climate, vegetation and fire regime at Lago di Massaciuccoli (Tuscany, Italy). J. Ecol. 95, 755–770.
- Colombaroli, D., Vannière, B., Chapron, E., Magny, M., Tinner, W., 2008. Fire-vegetation interactions during the Mesolithic-Neolithic transition at Lago dell'Accesa, Tuscany, Italy. Holocene 18, 679–692.
- Colombaroli, D., Tinner, W., van Leeuwen, J., Noti, R., Vescovi, E., Vannière, B., et al., 2009. Response of broadleaved evergreen Mediterranean forest vegetation to fire disturbance during the Holocene: insights from the peri-Adriatic region. J. Biogeogr. 36, 314–326.
- Combourieu Nebout, N., Peyron, O., Dormoy, I., Desprat, S., Beaudouin, C., Kotthoff, U., et al., 2009. Rapid climatic variability in the west Mediterranean during the last 25000 years from high resolution pollen data. Clim. Past 5, 503–521.
- Conedera, M., Krebs, P., Tinner, W., Pradella, M., Torriani, D., 2004. The cultivation of *Castanea sativa* (Mill.) in Europe, from its origin to its diffusion on a continental scale. Veg. Hist. Archaeobot. 13, 161–179.
- Conedera, M., Tinner, W., Neff, C., Meurer, M., Dickens, A.F., Krebs, P., 2009. Reconstructing past fire regimes: methods, applications, and relevance to fire management and conservation. Quat. Sci. Rev. 28, 555–576.
- Connor, S.E., Kvavadze, E.V., 2009. Modelling late Quaternary changes in plant distribution, vegetation and climate using pollen data from Georgia, Caucasus. J. Biogeogr. 36, 529–545.
- Cook, E.R., D'Arrigo, R.D., Mann, M.E., 2002. A well-verified, multiproxy reconstruction of the winter North Atlantic Oscillation Index since A.D. 1400. J. Clim. 15, 1754–1764.
- Corella, P., Moreno, A., Morellón, M., Rull, V., Giralt, S., Rico, M., et al., 2011. Climate and human impact on a meromictic lake during the last 6,000 years (Montcortes Lake, Central Pyrenees, Spain). J. Palaeolimnol. 46, 351–367.
- Cornes, R., Jones, P., Briffa, K.R., Osborn, T., 2010. A daily series of mean sea-level pressure for Paris, 1670–2007. Int. J. Climatol. doi: 10.1002/joc.2349, online first.
- Correia, A., Safanda, J., 2001. Ground surface temperature history at a single site in southern Portugal reconstructed from borehole temperatures. Global Planet. Change 19, 155–165.
- Corona, C., Guiot, J., Edouard, J.L., Chalié, F., Büntgen, U., Nola, P., et al., 2010. Millennium-long summer temperature variations in the European Alps as reconstructed from tree rings. Clim. Past 6, 379–400.
- Cronin, T.M., Dwyer, G.S., Kamiya, T., Schwede, S., Willard, D.A., 2003. Medieval Warm Period, Little Ice Age and 20th century temperature variability from Chesapeake Bay. Global Planet. Change 36, 17–29.
- Cullen, H.M., deMenocal, P.B., 2000. North Atlantic influence on Tigris–Euphrates streamflow. Int. J. Climatol. 20, 853–863.
- D'Arrigo, R., Cullen, H.M., 2001. A 350-year (AD 1628–1980) reconstruction of Turkish precipitation. Dendrochronologia 19, 169–177.

- Davis, B.A.S., Brewer, S., 2009. Orbital forcing and the role of the latitudinal temperature/insolation gradient. Clim. Dyn. 32, 143–165.
- Davis, B., Stevenson, A.C.S., Juggins, S., Brewer, S., 2001. Short-term climate events in the Mediterranean area during the Holocene; some preliminary results using pollen based reconstructions. Terra Nostra 2, 24–29.
- Davis, B.A.S., Brewer, S., Stevenson, A.C., Guiot, J., Data Contributors, 2003. The temperature of Europe during the Holocene reconstructed from pollen data. Quat. Sci. Rev. 22, 1701–1716.
- Davis, B.A.S., Stevenson, A.C., 2007. The 8.2 ka event and early-mid Holocene forest, fires, and flooding in the Central Ebro Desert, NE Spain. Quat. Sci. Rev. 26, 1695–1712.
- De Beaulieu, J.L., Miras, Y., Andrieu-Ponel, V., Guiter, F., 2005. Vegetation dynamics in north-western Mediterranean regions: instability of the Mediterranean bioclimate. Plant Biosyst. 139, 114–126.
- Deckers, K., 2005. Post-Roman history of river systems in Western Cyprus: causes and archaeological implications. J. Mediterranean Archaeol. 18, 155–181.
- Dermody, B.J., de Boer, H.J., Bierkens, M.F.P., Weber, S.L., Wassen, M.J., Dekker, S.C., 2012. A seesaw in Mediterranean precipitation during the Roman Period linked to millennial-scale changes in the North Atlantic. Clim. Past 8, 637–651.
- Dezileau, L., Sabatier, P., Blanchemanche, P., Joly, B., Swingedouw, D., Cassou, C., et al., 2011. Increase of intense storm activity during the Little Ice Age on the French Mediterranean Coast. Palaeogeogr. Palaeoclimatol. Palaeoecol. 299, 289–297.
- Di Donato, V., Esposito, P., Russo-Erniolli, E., Scarano, A., Cheddadi, R., 2008. Coupled atmospheric and marine palaeoclimatic reconstruction for the last 35 ka in the Sele Plain–Gulf of Salerno area (southern Italy). Quat. Int. 190, 146–157.
- Dormoy, I., Peyron, O., Combourieu-Neboutb, N., Goring, S., Kotthoff, U., Magny, M., et al., 2009. Terrestrial climate variability and seasonality changes in the Mediterranean region between 15000 and 4000 years BP deduced from marine pollen records. Clim. Past 5, 615–632.
- Dubinkina, S., Goosse, H., Sallaz-Damaz, Y., Crespin, E., Crucifix, M., 2011. Testing a particle filter to reconstruct climate changes over the past centuries. Int. J. Bifurc. Chaos 21, 3611–3618.
- Eastwood, W.J., Roberts, N., Lamb, H.F., 1998. Palaeoecological and archaeological evidence for human occupance in southwest Turkey: The Beyşehir Occupation Phase. Anatolian Stud. 48, 69–86.
- Eastwood, W.J., Roberts, N., Lamb, H.F, Tibby, J.C., 1999. Holocene environmental change in southwest Turkey: a palaeoecological record of lake and catchment-related changes. Quat. Sci. Rev. 18, 671–696.
- Eastwood, W.J., Leng, M.J., Roberts, N., Davis, B.A.S., 2006. Holocene climate change in the eastern Mediterranean region: a comparison of stable isotope and pollen data from a lake record in southwest Turkey. J. Quat. Sci. 22, 327–341.
- Ellenblum, R., 2012. The Collapse of the Eastern Mediterranean. The Hebrew University of Jerusalem, Israel, in press.
- England, A., Eastwood, W.J., Roberts, C.N., Turner, R., Haldon, J.F., 2008. Historical land-scape change in Cappadocia (central Turkey): a palaeoecological investigation of annually-laminated sediments from Nar lake. Holocene 18, 1229–1245.
- Esper, J., Frank, D.C., Büntgen, U., Verstege, A., Luterbacher, J., Xoplaki, E., 2007. Long-term drought severity variations in Morocco. Geophys. Res. Lett. 34, L17702.
- Evensen, G., 1997. Advanced data assimilation for strongly nonlinear dynamics. Mon. Weather Rev. 125, 1342–1354.

- Faccenna, C., Becker, T.W., Lucente, F.P., Jolivet, L., Rossetti, F., 2001. History of subduction and back-arc extension in the Central Mediterranean. Geophys. J. Int. 145, 809–820.
- Faccenna, C., Piromallo, C., Crespo Blanc, A., Jolivet, L., Rossetti, F., 2004. Lateral slab deformation and the origin of the arcs of the western Mediterranean. Tectonics 23, TC1012. doi: 10.1029/2002TC001488.
- Fairbanks, R.G., 1989. A 17000-year glacio-eustatic sea level record: influence of glacial melting rates on the Younger Dryas event ane deep circulation. Nature 342, 637–642.
- Felis, T., Pätzold, J., 2003. Climate records from corals. In: Wefer, G., Lamy, F., Mantoura, F. (Eds.), Marine Science Frontiers for Europe. Springer, Berlin, pp. 11–27.
- Felis, T., Rimbu, N., 2010. Mediterranean climate variability documented in oxygen isotope records from northern Red Sea corals—a review. Global Planet. Change 71, 232–241.
- Felis, T., Pätzold, J., Loya, Y., Fine, M., Nawar, A.H., Wefer, G., 2000. A coral oxygen isotope record from the northern Red Sea documenting NAO, ENSO, and North Pacific teleconnections on Middle East climate variability since the year 1750. Palaeoceanography 15, 679–694.
- Felis, T., Lohmann, G., Kuhnert, H., Lorenz, S.J., Scholz, D., Pätzold, J., et al., 2004. Increased seasonality in Middle East temperatures during the last interglacial period. Nature 429, 164–168.
- Ferranti, L., Antonioli, F., Mauz, B., Amorosi, A., Dai Pra, G., Mastronuzzi, G., et al., 2006. Last interglacial sea level high stand markers along the coast of the Italian Peninsula: tectonic implications. Quat. Int. 145–146, 30–54.
- Finsinger, W., Heiri, O., Valsecchi, V., Tinner, W., Lotter, A.F., 2007. Modern pollen assemblages as climate indicators in southern Europe. Global Ecol. Biogeogr. 16, 567–582.
- Finne, M., Holmgren, K., Sundqvist, H.S., Weiberg, E., Lindblom, M., 2011. Climate in the eastern Mediterranean, and adjacent regions, during the past 6000 years—a review. J. Archaeol. Sci. 38, 3153–3173.
- Fleitmann, D., Cheng, H., Bardertscher, S., Edwards, R.L., Mudwards, S., Göktürk, O.L., et al., 2009. Timing and climatic impact of Greenland interstadials recorded in stalagmites from northern Turkey. Geophys. Res. Lett. 36, L19707. doi: 10.1029/2009gl040050.
- van de Flierdt, T., Robinson, L.F., Adkins, J.F., 2010. Deep-sea coral aragonite as a recorder for the neodymium isotopic composition of seawater. Geochim. Cosmochim. Acta 74, 6014–6032.
- Frank, D., Esper, J., 2005. Characterization and climate response patterns of a high-elevation, multi-species tree-ring network for the European Alps. Dendrochronologia 22, 107–121.
- Frisia, S., Borsato, A., Preto, N., McDermott, F., 2003. Late Holocene annual growth in three Alpine stalagmites records the influence of solar activity and the North Atlantic Oscillation on winter climate. Earth Planet. Sci. Lett. 216, 411–424.
- Frisia, S., Borsato, A., Spoetl, C., Miorandi, R., Villa, I., Cucci, F., 2005. Climate variability in the South-Eastern Alps of Italy over the last 17,000 years reconstructed from stalagmite records. Boreas 34, 445–455.
- Frisia, S., Borsato, A., Mangini, A., Spoetl, C., Madonia, G., Sauro, U., 2006. Holocene record of climate changes and land use in Sicily reconstructed from a stalagmite. Quat. Res. 66, 388–400.
- Fritz, S.C., 2008. Deciphering climate history from lake sediments. J. Palaeolimnol. 39, 5–16.
- Frogley, M.R., Griffiths, H.I., Heaton, T.H.E., 2001. Historical biogeography and Late Quaternary environmental change of Lake Pamvotis, Ioannina (north-western Greece): evidence from ostracods. J. Biogeogr. 28, 745–756.
- Fuchs, M., Lang, A., 2001. OSL dating of coarse-grain fluvial quartz using single-aliquot protocols on sediments from NE Peloponnese, Greece. Quat. Sci. Rev. 20, 783–787.

- Fuchs, M., Wagner, G.A., 2003. Recognition of insufficient bleaching by small aliquots of quartz for reconstructing soil erosion in Greece. Quat. Sci. Rev. 22, 1161–1167.
- Fuchs, M., Wagner, G.A., 2005. The chronostratigraphy and geoarchaeological significance of an alluvial geoarchive: comparative OSL and AMS14c dating from Greece. Archaeometry 47, 849–860.
- Gagen, M., McCarroll, D., Loader, N.J., Robertson, I., Jalkanen, R., Anchukaitis, K.J., 2007. Exorcising the "segment length curse": summer temperature reconstruction since AD 1640 using non-detrended stable carbon isotope ratios from pine trees in northern Finland. Holocene 17, 435–446.
- Gallego, D., García-Herrera, R., Ribera, P., Jones, P.D., 2005. Seasonal mean pressure reconstruction for the North Atlantic (1750–1850) based on early marine data. Clim. Past 1, 19–33.
- Gallego, D., García-Herrera, R., Prieto, M.R., Peña-Ortiz, C., 2008. On the quality of climate proxies derived from newspaper reports—a case study. Clim. Past 4, 11–18.
- Garcia-Herrera, R., Können, G.P., Wheeler, D.A., Prieto, M.R., Jones, P.D., Koek, F.B., 2005. CLIWOC: a climatological database for the world's oceans 1750–1854. Clim. Change 73, 1–12.
- Garnsey, P., 1988. Famine and Food Supply in the Graeco-Roman World: Responses to Risk and Crisis. Cambridge University Press, Cambridge.
- Génova, M., 2000. Tree rings and pointer years of Sistema Central (Spain) in the last four hundred. Boletin de la Real Sociedad Espanola de Historia Natural Seccion Biologica 96, 33–42.
- Génova, M, Cancio, A.F., 1999. Tree rings and climate of *Pinus nigra* subsp. *salzmannii* in central Spain. Dendrochronologia 17, 75–85.
- Giorgi, F., 2006. Climate change hot-spots. Geophys. Res. Lett. 33, L08707. doi: 10.1029/2006GL025734.
- Glueck, M.F., Stockton, C.W., 2001. Reconstruction of the North Atlantic Oscillation, 1429– 1983. Int. J. Climatol. 21, 1453–1465.
- Gobet, E., Tinner, W., Hubschmid, P., Jansen, I., Wehrli, M., Ammann, B., et al., 2000. Influence of human impact and bedrock differences on the vegetational history of the Insubrian Southern Alps. Veg. Hist. Archaeobot. 9, 175–178.
- Göktürk, O.M., 2011. Climate in the Eastern Mediterranean Through the Holocene Inferred from Turkish Stalagmites. Unpublished Ph.D. thesis, University of Bern, 113 pp.
- Göktürk, O.M., Fleitmann, D., Badertscher, S., Cheng, H., Edwards, R.L., Tüysüz, O., 2011. Climate on the Southern Black Sea coast during the Holocene. Quat. Sci. Rev. 30, 2433–2445.
- Goldberg, P., 1984. Late Quaternary history of the Qadesh Barnea, northeastern Sinai. Z. Geomorphol. N.F. 28, 193–217.
- Gómez-Navarro, J.J., Montávez, J.P., Jimenez-Guerrero, P., Jerez, S., Gonzalez-Rouco, J.F., 2010. Common warming patterns in an ensemble of regional climate change projections. Meteorol. Z. 19, 275–285.
- Gómez-Navarro, J.J., Montávez, J.P., Jerez, S., Jiménez-Guerrero, P., Lorente-Plazas, R., González-Rouco, J.F., et al., 2011. A regional climate simulation over the Iberian Peninsula for the last millennium. Clim. Past 7, 451–472. doi: 10.5194/cp-7-451-2011.
- Gomis, D., Tsimplis, M., Marcos, M., Fenoglio-Marc, L., Pérez, B., Raicich, F., et al., 2012. Mediterranean Sea Level Variability and Trends, this book.
- González-Rouco, J.F., von Storch, H., Zorita, E., 2003. Deep soil temperature as a proxy for surface air-temperature in a coupled model simulation of the last thousand years. Geophys. Res. Lett. 30 (21), 2116–2119.
- González-Rouco, J.F., Beltrami, H., Zorita, E., von Storch, H., 2006. Simulation and inversion of borehole temperature profiles in surrogate climates: spatial distribution and surface coupling. Geophys. Res. Lett. 33, L01703.

- González-Rouco, J.F., Beltrami, H., Zorita, E., Stevens, M.B., 2009. Borehole climatology: a discussion based on contributions from climate modelling. Clim. Past 5, 97–127.
- Good, P., Moriondo, M., Giannakopoulos, C., Bindi, M., 2008. The meteorological conditions associated with extreme fire risk in Italy and Greece: relevance to climate model studies. Int. J. Wildland Fire 17, 155–165.
- Goosse, H., Crowley, T.J., Zorita, E., Ammann, C.M., Renssen, H., Driesschaert, E., 2005. Modelling the climate of the last millennium: what causes the differences between simulations? Geophys. Res. Lett. 32, L06710.
- Goosse, H., Arzel, O., Luterbacher, J., Mann, M.E., Renssen, H., Riedwyl, N., et al., 2006a. The origin of the European "Medieval Warm Period". Clim. Past 2, 99–113.
- Goosse, H., Renssen, H., Timmermann, A., Bradley, R.S., Mann, M.E., 2006b. Using paleoclimate proxy-data to select optimal realisations in an ensemble of simulations of the climate of the past millennium. Clim. Dyn. 27, 165–184.
- Goosse, H., Crespin, E., de Montety, A., Mann, M.E., Renssen, H., Timmermann, A., 2010a. Reconstructing surface temperature changes over the past 600 years using climate model simulations with data assimilation. J. Geophys. Res. 115, D09108. doi: 10.1029/2009JD012737 2010.
- Goosse, H., Crespin, E., Sallaz-Damaz, Y., Crucifix, M., 2010b. Testing a data assimilation method devoted to reconstruct the climate of the past millennium. Geophys. Res. Abstr., 12. (available at http://meetingorganizer.copernicus.org/EGU2010/EGU2010-1713.pdf).
- Goosse, H., Guiot, J., Mann, M.E., Dubinkina, S., Sallaz-Damaz, Y., 2012. The medieval climate anomaly in Europe: comparison of the summer and annual mean signals in two reconstructions and in simulations with data assimilation. Glob. Plan. Change 84–85, 35–47.
- Goosse, H., Crespin, E., Dubinkina, S., Loutre, M.-F., Mann, M.E., Renssen, H., et al., 2012. The role of forcing and internal dynamics in explaining the "Medieval Climate Anomaly". Clim. Dyn. doi: 10.1007/s00382-012-1297-0 in press.
- Graham, N.E., Ammann, C.M., Fleitmann, D., Cobb, K.M., Luterbacher, J., 2011. Support for global climate reorganization during the "Medieval Climate Anomaly". Clim. Dyn. 37, 1217–1245.
- Greenbaum, N., Schick, A.P., Baker, V.R., 2000. The palaeoflood record of a hyperarid catchment, Nahal Zin, Negev Desert, Israel. Earth Surf. Process. Landforms 25, 951–971.
- Griggs, C., DeGaetano, A., Kuniholm, P., Newton, M., 2007. A regional high-frequency reconstruction of May–June precipitation in the north Aegean from oak tree rings, AD 1089–1989. Int. J. Climatol. 27, 1075–1089.
- Grove, A.T., Rackham, O., 2001. The Nature of Mediterranean Europe. An Ecological History. Yale University Press, New Haven and London.
- Guilbert, X., 1994. Les crues de la Durance depuis le XIVème siècle. Fréquence, périodicité et interprétation paléo-climatique. Mémoire de maîtrise de Géographie. Université d'Aix-Marseille I, Aix-en-Provence, pp. 350.
- Guiot, J., Wu, H., Garreta, V., Hatté, C, Magny, M., 2009. A few prospective ideas on climate reconstruction: from a statistical single proxy approach towards a multi-proxy and dynamical approach. Clim. Past 5, 571–583.
- Guiot, J., Corona, C., ESCARSEL members, 2010. Growing season temperatures in Europe and climate forcings over the past 1400 years. PLOS One 5, 1–15.
- Harrison, S.P., Digerfeldt, G., 1993. European lakes as palaeohydrological and palaeoclimatic indicators. Quat. Sci. Rev. 12, 233–248.

- Heim, C., Nowaczyk, N.R., Negendank, J.F.W., Leroy, S.A.G., Ben-Avraham, Z., 1997. Near Eastern desertification: evidence from the Dead Sea. Naturwissenschaften 84, 398–401.
- Huang, S., Pollack, H.N., 1998. Global Borehole Temperature Database for Climate Reconstruction, IGBP PAGES/World Data Center-A for Palaeoclimatology Data Contribution Series 1998-044. NOAA/NGDC Palaeoclimatology Program, Boulder, CO, USA. GR1.
- Hughes, M.K., Guiot, J., Ammann, C.M., 2010. Emerging techniques and concepts offer ways to improve the use of process knowledge in reconstructions of past climate, and to make more comprehensive estimates of the uncertainties associated with them. PAGES News 18, 87–89.
- Huntley, B., 1998. The dynamic response of plants to environmental change and the resulting risks of extinction. In: Mace, G.M., Balmford, A., Ginsberg, J.R. (Eds.), Conservation in a Changing World. Cambridge University Press, Cambridge, UK, pp. 69–85.
- Huntley, B., 1990a. European vegetation history: palaeo-vegetation maps from pollen data—13000 BP to present. J. Quat. Sci. 5, 103–122.
- Huntley, B., 1990b. Post-glacial forests: compositional changes in response to climatic change. J. Veg. Sci. 1, 507–518.
- Huntley, B., Birks, H.J.B., 1983. An Atlas of Past and Present Pollen Maps for Europe: 0–13000 Years Ago. Cambridge University Press, Cambridge.
- Huntley, B., Watts, W.A., Allen, J.R.M., Zolitschka, B., 1999. Palaeoclimate, chronology and vegetation history of the Weichselian Lateglacial: comparative analysis of data from three cores at Lago Grande di Monticchio, southern Italy. Quat. Sci. Rev. 18, 945–960.
- Jalut, G., Esteban Amat, A., Riera i Mora, S., Fontugne, M., Mook, R.A., Bonnet, L., et al., 1997. Holocene climatic changes in the western Mediterranean: installation of the Mediterranean climate. C. R. Acad. Sci. Paris 325, 327–334.
- Jalut, G., Dedoubata, J.J., Fontugneb, M., Ottoa, T., 2008. Holocene circum-Mediterranean vegetation changes: climate forcing and human impact. Quat. Int. 200, 4–18.
- Jansen, E., Overpeck, J., Briffa, K.R., Duplessy, J.C., Joos, F., Masson-Delmotte, V., et al., 2007. Palaeoclimate. In: Solomon, S., Qin, D., Manning, M., Chen, Z., Marquis, M., Averyt, K.B., Tignor, M., Miller, H.L. (Eds.), Climate Change 2007: The Physical Science Basis. Contribution of Working Group I to the Fourth Assessment Report of Intergovernmental Panel on Climate Change. Cambridge University Press, Cambridge, UK and New York, NY.
- Jex, C.N., Baker, A., Fairchild, I.J., Eastwood, W.J., Leng, M.J., Sloane, H.J., et al., 2010. Calibration of speleothem $\delta^{18}O$ with instrumental climate records from Turkey. Global Planet. Change 71, 207–217.
- Jex, C.N., Baker, A., Eden, J.M., Eastwood, W.J., Fairchild, I.J., Leng, M.J., et al., 2011. A 500 yr speleothem-derived reconstruction of late autumn-winter precipitation, northeast Turkey. Quat. Res. 75, 399–405.
- Jing, Z., Rapp, G., 2003. The coastal evolution of the Ambracian Embayment and its relationship to archaeological settings. In: Wiseman, J., Zachos, K.L. (Eds.), Landscape Archaeology in Southern Epirus. American School of Classical Studies at Athens, Greece, Athens.
- Jones, M.D., Leng, M.J., Roberts, N., Türke, M., Moyeed, R., 2005. A coupled calibration and modelling approach to the understanding of dry-land lake oxygen isotope records. J. Palaeolimnol. 34, 391–411.
- Jones, M.D., Roberts, N., Leng, M.J., Türke, M., 2006. A high-resolution late Holocene lake isotope record from Turkey and links to North Atlantic and monsoon climate. Geology 34 (5), 361–364.
- Jones, P.D., Salmon, M., 2005. Preliminary reconstructions of the North Atlantic Oscillation and the Southern Oscillation index from wind strength measures taken during the CLIWOC period. Clim. Change 73, 131–154.

- Jones, P.D., Briffa, K.R., Osborn, T.J., Lough, J.M., Van Ommen, T.D., Vinther, B.M., et al., 2009. High resolution palaeoclimatology of the last millennium: a review of current status and future prospects. Holocene 19, 3–49.
- Jorda, M., Provansal, M., 1996. Impact de l'anthropisation et du climat sur le détritisme en France du sud-est (Alpes du Sud et Provence). Bulletin de la Société Géologique de France 167, 159–168.
- Jorda, M., Miramont, C., Rosique, T., Sivan, O., 2002. Evolution de l'hydrosystème durancien (Alpes du Sud, France) depuis la fin du Pléniglaciaire supérieur. In: Bravard, J.-P., Magny, M. (Eds.), Les Fleuves ont une Histoire, Paléo-environnement des Rivières et des lacs Français Depuis 15000 ans. Errance, Paris, pp. 239–249.
- Julià, R., Burjachs, F., Dasí, M.J., Mezquita, F., Miracle, R.M., Roca, J.R., et al., 1998.
 Meromixis origin and recent trophic evolution in the Spanish mountain lake La Cruz.
 Aquat. Sci. 60, 279–299.
- Kaltenrieder, P., Procacci, G., Vannière, B., Tinner, W., 2011. Vegetation and fire history of the Euganean Hills (Colli Euganei) as recorded by Lateglacial and Holocene sedimentary series from Lago della Costa (northeastern Italy). Holocene 21, 53–73.
- Kamenik, C., Van Der Knaap, W.O., Van Leeuwen, J.F.N., Goslar, T., 2009. Pollen/climate calibration based on a near-annual peat sequence from the Swiss Alps. J. Quat. Sci. 24, 529–546.
- Kaniewski, D., Paulissen, E., Van Campo, E., Weiss, H., Otto, T., Bretschneider, J., et al., 2010. Late second-early first millennium BC abrupt climate changes in coastal Syria and their possible significance for the history of the Eastern Mediterranean. Quat. Res. 74, 207–215.
- Kaniewski, D., Van Campo, E., Paulissen, E., Weiss, H., Bakker, J., Rossignol, I., et al., 2011a. The medieval climate anomaly and the Little Ice Age in coastal Syria inferred from pollen-derived palaeoclimatic patterns. Glob. Plan. Change 78, 178–187.
- Kaniewski, D., Van Campo, E., Paulissen, E., Weiss, H., Otto, T., Bakker, J., et al., 2011b. Medieval coastal Syrian vegetation patterns in the principality of Antioch. The Holocene 21, 251–262.
- Kaniewski, D., van Campo, E., Weiss, H., 2012. Drought is a recurring challenge in the Middle East. Proc. Natl. Acad. Sci. USA 109, doi: 10.1073/pnas.1116304109.
- Kaplan, J.O., Krumhardt, K.M., Zimmerman, N., 2009. The prehistorical and preindustrial deforestation of Europe. Quat. Sci. Rev. 28, 3016–3034.
- Keigwin, L.D., 1996. The Little Ice Age and medieval warm period in the Sargasso Sea. Science 274, 1504–1508.
- Kelly, M.G., Huntley, B., 1991. An 11000-year record of vegetation and environment from Lago-Di-Martignano, Latium, Italy. J. Quat. Sci. 6, 209–224.
- Kisley, M.E., Hartmann, A., Bar-Yosef, O., 2006. Early domesticated fig in the Jordan Valley. Science 312, 1372–1374.
- Köse, N., Akkemik, Ü., Dalfes, H.N., Özeren, M.S., 2011. Tree-ring reconstructions of May–June precipitation for western Anatolia. Quat. Res. 75, 438–450.
- Kotthoff, U., Pross, J., Muller, U.C., Peyron, O., Schmiedl, G., Schulz, H., et al., 2008. Climate dynamics in the borderlands of the Aegean Sea during formation of sapropel S1 deduced from a marine pollen record. Quat. Sci. Rev. 27, 832–845.
- Koukouvelas, I.K., Stamatopoulos, L., Katsonopoulou, D., Pavlides, S., 2001. A palaeoseis-mological and geoarchaeological investigation of the Eliki fault, Gulf of Corinth, Greece. J. Struct. Geol. 23, 531–543.
- Kuglitsch, F.G., 2010. Extreme Temperature Events in the Mediterranean Region. Ph.D. Thesis. University of Bern, Bern, Switzerland.
- Kulick, R.E., Manning, S.W., Wazny, T., Watkins, J., n.d. Dendrochronology in Cyprus: a preliminary reconstruction (AD 1531–2006) of Spring/Summer precipitation in

- the Chionistra Area of the Troodos Mountains. Applications to Environmental and Archaeological Research. Submitted to appear in the published proceedings from the International Congress on Archaeological Sciences in the Eastern Mediterranean and the Near East (ICASEMNE), 29 April–1 May, 2010, Cyprus.
- Kuniholm, P.I., 1996. The prehistoric Aegean: dendrochronological progress as of 1995. Acta Archaeol. 67, 327–335.
- Kuniholm, P.I., Watkins, J.D., Petrucci, A.G., 2007. Aegean Dendrochronology Project: 2004–2006 Results Proceedings of the XXII. Arkeometri Sonuçlari Toplantisi, 29 Mayıs–2 Haziran 2006, Çanakkale: 59–70. Ankara, Kültür ve Turizm Bakanlığı Dösimm Basimevi.
- Küttel, M., Xoplaki, E., Gallego, D., Luterbacher, J., Garcia-Herrera, R., Allan, R., et al., 2010. The importance of ship log data: reconstructing North Atlantic, European and Mediterranean sea level pressure fields back to 1750. Clim. Dyn. 34, 1115–1128.
- Kuzucuoğlu, C., Dörfler, W., Kunesch, S., Goupille, F., 2011. Mid- to late-Holocene climate change in central Turkey: the Tecer Lake record. Holocene 21, 173–188.
- Laborel, J., Morhange, C., Lafont, R., LeCampion, J., Laborel- Deguen, F., Sartoretto, S., 1994. Biological evidence of sea-level rise during the past 4500 years on the rocky coasts of continental southwestern France and Corsica. Mar. Geol. 120, 203–223.
- Lachniet, M.S., 2009. Climatic and environmental controls on speleothem oxygen-isotope values. Quat. Sci. Rev. 28, 412–432.
- Lamb, H.F., van der Kaars, S., 1995. Vegetational response to Holocene climatic change: pollen and palaeolimnological data from the Middle Atlas, Morocco. Holocene 5, 400–408.
- Lambeck, K., Bard, E., 2000. Sea-level change along the French Mediterranean coast since the time of the Last Glacial Maximum. Earth Planet. Sci. Lett. 175 (3–4), 202–222.
- Lambeck, K., Purcell, A., 2005. Sea-level change in the Mediterranean Sea since the LGM: model predictions for tectonically stable areas. Quat. Sci. Rev. 24, 1969–1988.
- Lambeck, K., Antonioli, F., Purcell, A., Silenzi, S., 2004a. Sea level change along the Italian coast for the past 10,000 yrs. Quat. Sci. Rev. 23, 1567–1598.
- Lambeck, K., Anzidei, M., Antonioli, F., Benini, A, Esposito, E., 2004b. Sea level in Roman time in the Central Mediterranean and implications for modern sea level rise. Earth Planet. Sci. Lett. 224, 563–575.
- Lambeck, K., Purcell, A., Funder, S., Kjær, K., Larsen, E., Möller, P., 2006. Constraints on the Late Saalian to early Middle Weichselian ice sheet of Eurasia from field data and rebound modelling. Boreas 35 (3), 539–575.
- Lambeck, K., Antonioli, F., Anzidei, M., Ferranti, L., Leoni, G., Schicchitano, G., et al., 2010a. Sea level change along the Italian coast during the Holocene and projections for the future. Quat. Int. 232, 250–257.
- Lambeck, K., Woodroffe, C.D., Antonioli, F., Anzidei, M., Gehrels, W.R., Laborel, J., et al., 2010b. Palaeo-environmental records, geophysical modelling and reconstruction of sea-level trends and variability on centennial and longer time scales. In: Church, J., Woodworth, P., Aarup, T., Wilson, S. (Eds.), Understanding Sea-level Rise and Variability. Wiley-Blackwell, Oxford, p. 456.
- Lambeck, K., Purcell, A., Zhao, J., Svennson, N.O., 2010c. The Scandinavian ice sheet: from MIS 4 to the end of the Last Glacial Maximum. Boreas 39 (2), 410–435.
- Lang, G., 1994. Quartäre Vegetationsgeschichte Europas. Methoden und Ergebnisse. G. Fischer, Jena, pp. 462.
- Lawson, I., Frogley, M., Bryant, C., Preece, R., Tzedakis, P., 2004. The Lateglacial and Holocene environmental history of the Ioannina basin, north-west Greece. Quat. Sci. Rev. 23, 1599–1625.
- Lean, J., Rind, D., 1999. Evaluating sun-climate relationships since the Little Ice Age. J. Atmos. Sol. Terr. Phys. 61, 25–36.

- van Leeuwen, P.J., 2009. Particle filtering in geophysical systems. Mon. Weather Rev. 137, 4089–4114.
- Leng, M.J., Jones, M.D., Frogley, M., Eastwood, W.J., Roberts, C.N., 2010. Detrital carbonate influences on bulk oxygen and carbon isotope composition of lacustrine sediments from the Mediterranean. Global Planet. Change 71 (3–4), 175–182.
- Lespez, L., 2003. Geomorphic responses to long-term land use changes in Eastern Macedonia (Greece). Catena 51, 181–208.
- Levani, T., Toromani, E., 2010. Austrian pine (*Pinus nigra* Arnold.) tree-ring width chronology from northeast Albania—preliminary results. TRACE 8, 104–109.
- Little, L.K. (Ed.), 2006. Plague and the End of Antiquity: The Pandemic of 541–750. Cambridge University Press, Cambridge.
- Ljungqvist, F.C., Krusic, P.J., Brattström, G., Sundqvist, H.S., 2012. Northern Hemisphere temperature patterns in the last 12 centuries. Clim. Past 8, 227–249.
- Llasat, M.C., Barriendos, M., Barrera, A., Rigo, T., 2005. Floods in Catalonia (NE Spain) since the 14th century. Climatological and meteorological aspects from historical documentary sources and old instrumental records. J. Hydrol. 313, 32–47.
- Lohmann, G., 2008. Linking data and models. PAGES News 16, 4-5.
- Luterbacher, J., Xoplaki, E., Dietrich, D., Jones, P.D., Davies, T.D., Portis, D., et al., 2002. Extending North Atlantic Oscillation reconstructions back to 1500. Atmos. Sci. Lett. 2, 114–124. doi: 10.1006/asle.2001.0044.
- Luterbacher, J., Dietrich, D., Xoplaki, E., Grosjean, M., Wanner, H., 2004. European seasonal and annual temperature variability, trends, and extremes since 1500. Science 303, 1499–1503.
- Luterbacher, J., Xoplaki, E., Casty, C., Wanner, H., Pauling, A., Küttel, M., et al., 2006. Mediterranean climate variability over the last centuries: a review. In: Lionello, P., Malanotte-Rizzoli, P., Boscolo, R. (Eds.), The Mediterranean Climate: An Overview of the Main Characteristics and Issues. Elsevier, Amsterdam, pp. 27–148.
- Luterbacher, J., Koenig, S.J., Franke, J., van der Schrier, G., Della Marta, P.M., Jacobeit, J., et al., 2010. Circulation dynamics and influence on European and Mediterranean January–April climate over the past half millennium: results and insights from instrumental data, documentary proxy evidence and coupled climate models. Clim. Change 101, 201–234.
- Maas, G.S., 1998. River Response to Quaternary Environmental Change, Southwestern Crete, Greece. Ph.D. Thesis. School of Geography, University of Leeds.
- Maas, G.S., Macklin, M.G., 2002. The impact of recent climate change on flooding and sediment supply within a Mediterranean mountain catchment, southwestern Crete, Greece. Earth Surf. Process. Landforms 27, 1087–1105.
- Maas, G.S., Macklin, M.G., Kirkby, M.J., 1998. Late Pleistocene and Holocene River development in Mediterranean steepland environments, Southwest Crete, Greece. In: Benito, G., Baker, V.R., Gregory, K.J. (Eds.), Palaeohydrology and Environmental Change. Wiley, Chichester, pp. 153–165.
- MacDougall, A.H., Beltrami, H., González-Rouco, J.F., Stevens, M.B., Bourlon, E., 2010. Comparison of observed and general circulation model derived continental subsurface heat flux in the Northern Hemisphere. J. Geophys. Res. 111, D12109. doi: 10.1029/2009JD013170.
- Macklin, M.G., Lewin, J., 2003. River sediments, great floods and centennial-scale Holocene climate change. J. Quat. Sci. 18, 101–105.
- Macklin, M.G., Woodward, J., 2009. River systems and environmental change. In: Woodward, J. (Ed.), The Physical Geography of the Mediterranean. Oxford University Press, Oxford, pp. 319–352.

- Macklin, M.G., Lewin, J., Woodward, J.C., 1995. Quaternary fluvial systems in the Mediterranean basin. In: Lewin, J., Macklin, M.G., Woodward, J.C. (Eds.), Mediterranean Quaternary River Environments. Balkema, Rotterdam, pp. 1–25.
- Macklin, M.G., Benito, G., Gregory, K.J., Johnstone, E., Lewin, J., Soja, R., et al., 2006. Past hydrological events reflected in the Holocene fluvial history of Europe. Catena 66, 145–154.
- Macklin, M.G., Tooth, S., Brewer, P.A., Noble, P.L., Duller, G.A.T., 2010. Holocene flooding and river development in a Mediterranean steepland catchment: the Anapodaris Gorge, south-central Crete, Greece. Global Planet. Change 70, 35–52.
- Magny, M., 2006. Holocene fluctuations of lake levels in west-central Europe: methods of reconstruction, regional pattern, palaeoclimatic significance and forcing factors In: Scott, A.E. (Ed.), Encyclopedia of Quaternary Science, Vol. 2 Elsevier, Amsterdam, pp. 1389–1399.
- Magny, M., de Beaulieu, J.L., Drescher-Schneider, R., Vannière, B., Walter-Simonnet, A.V., Miras, Y., et al., 2007. Holocene climate changes in the central Mediterranean as recorded by lake-level fluctuations at Lake Accesa (Tuscany, Italy). Quat. Sci. Rev. 26, 1736–1758.
- Magny, M., Vannière, B., Zanchetta, G., Fouache, E., Touchais, G., Petrika, L., et al., 2009. Possible complexity of the climatic event around 4300–3800 cal BP in the central and western Mediterranean. Holocene 19, 811–821.
- Magri, D., Parra, I., 2002. Late quaternary western Mediterranean pollen records and African winds. Earth Planet. Sci. Lett. 200, 401–408.
- Mangini, A., Spotl, C., Verdes, P., 2005. Reconstruction of temperature in the Central Alps during the past 2000 yr from a delta O-18 stalagmite record. Earth Planet. Sci. Lett. 235, 741–751.
- Mann, M.E., Zhang, Z., Hughes, M.K., Bradley, R.S., Miller, S.K., Rutherford, S., et al., 2008. Proxy-based reconstructions of hemispheric and global surface temperature variations over the past two millennia. Proc. Natl. Acad. Sci. USA 105, 13252–13257.
- Mann, M.E., Zhang, Z., Rutherford, S., Bradley, R.S., Hughes, M.K., Shindell, D., et al., 2009. Global signatures and dynamical origins of the Little Ice Age and Medieval Climate Anomaly. Science 326, 1256–1260.
- Manning, S.W., n.d. The Roman world and climate: context, relevance of climate change, and some issues. In: Harris, W.V. (Ed.), The Ancient Mediterranean Environment between Science and History, Brill.
- Manning, S.W., Kromer, B., Kuniholm, P.I., Newton, M.W., 2001. Anatolian tree-rings and a new chronology for the east Mediterranean Bronze–Iron Ages. Science 294, 2532–2535.
- Manning, S.W., Kromer, B., Bronk Ramsey, C., Pearson, C.L., Talamo, S., Trano, N., et al., 2010. ¹⁴C Record and wiggle-match placement for the Anatolian (Gordion area) Juniper tree-ring chronology 1729 to 751 cal BC, and typical Aegean/Anatolian (growing season related) regional ¹⁴C offset assessment. Radiocarbon 52, 1571–1597.
- Manning, S.W., Pearson, C.L., Griggs, C.B., Kromer, B., 2012. Dendro-wiggle-match placement of an oak tree-ring chronology from mid-first millennium AD Constantinople. Antiquity 86 (331). http://antiquity.ac.uk/projgall/manning331/.
- Manrique, E., Cancio, A.F., 2000. Extreme climatic events in dendroclimatic reconstructions from Spain. Clim. Change 44, 123–128.
- Marchal, O., Cacho, I., Stocker, T.F., Grimalt, J.O., Calvo, E., Martrat, B., et al., 2002. Apparent long-term cooling of the sea surface in the northeast Atlantic and Mediterranean during the Holocene. Quat. Sci. Rev. 21, 455–483.
- Marcos, M., Tsimplis, M.N., 2008. Coastal sea level trends in Southern Europe. Geophys. J. Int. 175, 70–82.

- Mareschal, J.C., Beltrami, H., 1992. Evidence for recent warming from perturbed thermal gradients: examples from eastern Canada. Clim. Dyn. 6, 135–143.
- Mariotti-Lippi, M., Bellini, C., Trinci, C., Benvenuti, M., Pallecchi, P., Sagri, M., 2007. Pollen analysis of the ship site of Pisa San Rossore (Tuscany, Italy): the implication for catastrophic hydrological events and climatic change during the late Holocene. Veg. Hist. Archaeobot. 16, 453–465.
- Martín-Chivelet, J., Muñoz-García, M.B., Lawrence Edwards, R., Turrero, M.M., Ortega, A.I., 2011. Land surface temperature changes in Northern Iberia since 4000 yr BP, based on δ ¹³C of speleothems. Glob. Plan. Change 77, 1–12.
- Martín-Puertas, C., Valero-Garcés, B.L., Mata, P., González-Sampériz, P., Bao, R., Moreno, A., et al., 2008. Arid and humid phases in Southern Spain during the last 4000 years: the Zoñar Lake record, Córdoba. Holocene 18, 907–921.
- Martín-Puertas, C., Jiménez-Espejo, F., Martínez-Ruiz, F., Nieto-Moreno, V., Rodrigo, M., Mata, M.P., et al., 2010. Late Holocene climate variability in the southwestern Mediterranean region: an integrated marine and terrestrial geochemical approach. Clim. Past 6, 807–816.
- Mason, H.E., Montagna, P., Kubista, L., Taviani, M., McCulloch, M., Phillips, B.L., 2011. Phosphate defects and apatite inclusions in coral skeletal aragonite revealed by solid-state NMR spectroscopy. Geochim. Cosmochim. Acta 75, 7446–7457.
- Mattey, D., Lowry, D., Duffet, J., Fisher, R., Hodge, E., Frisia, S., 2008. A 53 year seasonally resolved oxygen and carbon isotope record from a modem Gibraltar speleothem: reconstructed drip water and relationship to local precipitation. Earth Planet. Sci. Lett. 269, 80–95.
- McCormick, M., Dutton, P.E., Mayewski, P.A., 2007. Volcanoes and the climate forcing of Carolingian Europe, AD 750–950. Speculum 82, 865–895.
- McCormick, M., Büntgen, U., Cane, M., Cook, E., Harper, K., Huybers, P., et al., 2012. Climate change during and after the Roman Empire: reconstructing the past from diverse sources. J. Interdiscip. Hist. (in press).
- McCulloch, M., Taviani, M., Montagna, P., López Correa, M., Remia, A., Mortimer, G., 2010. Proliferation and demise of deep-sea corals in the Mediterranean during the Younger Dryas. Earth Planet. Sci. Lett. 298, 143–152.
- McDermott, F., 2004. Palaeo-climate reconstruction from stable isotope variations in spele-othems: a review. Ouat. Sci. Rev. 23, 901–918.
- McGarry, S., Bar-Matthews, M., Matthews, A., Vaks, A., Schilman, B., Ayalon, A., 2004. Constraints on hydrological and palaeotemperature variations in the Eastern Mediterranean region in the last 140 ka given by the dD values of speleothem fluid inclusions. Quat. Sci. Rev. 23 (7–8), 919–934.
- McMillan, E.A, Fairchild, I.J., Frisia, S., Borsato, A., McDermott, F., 2005. Annual trace element cycles in calcite-aragonite speleothems: evidence of drought in the western Mediterranean 1200–1100 yr BP. J. Quat. Sci. 20, 423–433.
- McNeil, J.R., 1992. The mountains of the Mediterranean world: an environmental history. Cambridge University Press, Cambridge.
- Melki, T., Kallel, N., Jorissen, F.J., Guichard, F., Dennielou, B., Berne, S., et al., 2009. Abrupt climate change, sea surface salinity and palaeoproductivity in the western Mediterranean Sea (Gulf of Lion) during the last 28 kyr. Palaeogeogr. Palaeoclimatol. Palaeoecol. 279, 96–113.
- Migowski, C., Stein, M., Prasad, S., Negendank, J.F.W., Agnon, A., 2006. Holocene climate variability and cultural evolution in the Near East from the Dead Sea sedimentary record. Quat. Res. 66, 421–431.

- Miller, R.L., Schmidt, G.A., Shindell, D.T., 2007. Forced annular variations in the 20th century Intergovernmental Panel on Climate Change Fourth Assessment Report models. J. Geophys. Res. 111, D18101.
- Milne, G.A., Gehrels, W.R., Hughes, C.W., Tamisiea, M.E., 2009. Identifying the causes of sea-level change. Nat. Geosci. 2, 471–478.
- Miramont, C., Belingard, C., Edouard, J.L., Jorda, M., 1999. Reconstitution des paléoenvironnements holocènes alpins et préalpins. Evaluation des paramètres climatiques et anthropiques responsables de l'évolution. Univ. Prahist. Archäol. 55, 189–196.
- Montagna, P., McCulloch, M., Taviani, M., Mazzoli, C., Vendrell, B., 2006. Phosphorus in cold-water corals as a proxy for seawater nutrient chemistry. Science 312, 1788–1791.
- Montagna, P., McCulloch, M., Mazzoli, C., Silenzi, S., Odorico, R., 2007. The non-tropical coral *Cladocora caespitosa* as the new climate archive for the Mediterranean sea: high-resolution (weekly) trace element systematics. Quat. Sci. Rev. 26, 441–462.
- Montagna, P., Silenzi, S., Devoti, S., Mazzoli, C., McCulloch, M., Scicchitano, G., et al., 2008. High-resolution natural archives provide new tools for climate reconstruction and monitoring in the Mediterranean Sea. Rend. Lincei 19, 121–140.
- Montagna, P., McCulloch, M., Taviani, M., Trotter, J., Silenzi, S., Mazzoli, C., 2009. An improved sampling method for coral P/Ca as a nutrient proxy. Geochim. Cosmochim. Acta 25, 1888–1947.
- Montagna, P., Taviani, M., Goldstein, S., McCulloch, M., López-Correa, M., Trotter, J., 2010a. The application of trace elements, "non-traditional" stable and radiogenic isotopes to Mediterranean deep-water corals to reconstruct past climate change. Hermione Annual Meeting, 12–16 April, 2010, Attard, Malta.
- Montagna, P., Goldstein, S., Taviani, M., Frank, N., 2010b. Neodymium isotopes in biogenic carbonates from the Mediterranean Sea: reliable archives of water mass circulation. The GEOTRACES Mediterranean Planning Workshop, 4–6 October, 2010, Nice, France.
- Morellón, M., Pérez-Sanz, A., Corella, J.P., Büntgen, U., Catalán, J., González-Sampériz, P., et al., 2012. A multi-proxy perspective on millennium-long climate variability in the Southern Pyrenees. Clim. Past 8, 683–700.
- Moreno, J.M., 1998. Recent history of forest fires in Spain. In: Moreno, J.M. (Ed.), Large Forest Fires. Backhuys, Leiden, pp. 159–185.
- Moreno, A., Valero-Garcés, B.L., González-Sampériz, P., Rico, M., 2008. Flood response to rainfall variability during the last 2000 years inferred from the Taravilla Lake record (Central Iberian Range, Spain). J. Palaeolimnol. 40, 943–961.
- Moreno, A., Pérez, A., Frigola, J., Nieto-Moreno, V., Rodrigo-Gámiz, M., González-Sampériz, P., et al., 2012. The Medieval Climate Anomaly in the Iberian Peninsula reconstructed from a compilation of marine and lake records. Quat. Sci. Rev., in press.
- Morhange, C., 1994. La mobilite recent de littorau provencaux: elements d'analyse geomorphologique. These de doctorat en Géographie Physique. Universite de Provence, Centre d'Aix, Janvier, 1994, p. 269.
- Morhange, C., Laborel, J., Hesnard, A., 2001. Changes of relative sea level during the past 5000 years in the ancient harbor of Marseilles, Southern France. Palaeogeogr. Palaeoclimatol. Palaeoecol. 166, 319–329.
- Morner, N.A., 2010. Some problems in the reconstruction of mean sea level and its changes with time. Quat. Int. 221, 3–8.
- Neukom, R., Gergis, J., 2011. Southern Hemisphere high-resolution palaeoclimate records of the last 2000 years. Holocene. doi: 10.1177/0959683611427335.
- Neumann, J., 1985. Climate change as a topic in the classical Greek and Roman literature. Clim. Change 7, 441–454.

- Neumann, F.H., Kagan, E.J., Schwab, M.J., Stein, M., 2007. Palynology, sedimentology and palaeoecology of the late Holocene Dead Sea. Quat. Sci. Rev. 26, 1476–1498.
- Newman, L., Wanner, H., Kiefer, T., 2009. Towards a global synthesis of the climate of the last two millennia. PAGES News 17, 130–131.
- NGRIP Dating Group, 2006. Greenland Ice Core Chronology 2005.
- Nicault, A., Alleaume, S., Brewer, S., Carrer, M., Nola, P., Guiot, J., 2008. Mediterranean drought fluctuation during the last 500 years based on tree-ring data. Clim. Dyn. 31, 227–245.
- Nisi, M.F., Antonioli, F., Dai Pra, G., Leoni, G., Silenzi, S., 2003. Coastal deformation between the Versilia and the Garigliano Plains (Italy) since the Last Interglacial stage. J. Quat. Sci. 18, 709–721.
- Noti, R., van Leeuwen, J.F.N., Colombaroli, D., Vescovi, E., Pasta, S., La Mantia, T., et al., 2009. Mid- and late-Holocene vegetation and fire history at Biviere di Gela, a coastal lake in southern Sicily, Italy. Veg. Hist. Archaeobot. 18, 371–387.
- Oldfield, F., Thompson, R., 2004. Archives and proxies along the PEP III transect. In: Battarbee, R.W., Gasse, F., Stickley, C.E. (Eds.), Past Climate Variability through Europe and Africa. Kluwer Academic Publishers, Dordrecht, The Netherlands, pp. 7–30.
- Onac, B.P., Breban, R., Kearns, J., Tămaş, T., 2002. Unusual minerals related to phosphate deposits in Cioclovina Cave, Şureanu Mts. (Romania). Theor. nd Appl. Karstology 15, 27–34.
- Orland, I.J., Bar-Matthews, M., Kita, N.T., Ayalon, A., Matthews, A., Valley, J.W., 2009. Climate deterioration in the Eastern Mediterranean as revealed by ion microprobe analysis of a speleothem that grew from 2.2 to 0.9 ka in Soreq Cave, Israel. Quat. Res. 71, 27–35.
- Osborn, T., Raper, S.C.B., Briffa, K.R., 2006. Simulated climate change during the last 1000 years: comparing the ECHO-G general circulation model with the MAGICC simple climate model. Clim. Dyn. 27, 185–187.
- Ozenda, P., Borel, J.L., 2000. An ecological map of Europe: why and how? C. R. Acad. Sci. Ser. III 323, 983–994.
- Panayotov, M., Bebi, P., Trouet, V., Yurukov, S., 2010. Climate signal in tree-ring chronologies of *Pinus peuce* and *Pinus heldreichii* from the Pirin Mountains in Bulgaria. Trees Struct. Funct. 24, 479–490. doi: 10.1007/s00468-010-0416-y.
- PAGES, 2009. Science Plan and Implementation Strategy. IGBP Report No. 57. IGBP Secretariat, Stockholm, p. 67.
- Pasquale, V., Verdoya, M., Chiozzi, P., Safanda, J., 2000. Evidence of climate warming from underground temperatures in NW Italy. Global Planet. Change 25, 215–222.
- Pasquale, V., Verdoya, M., Chiozzi, P., Bodri, L., Bellani, S., 2005. Temperature signal in the underground for climate history reconstruction in Italy. Global Planet. Change 47, 36–50.
- Pausas, J.G., 2004. Changes in fire and climate in the eastern Iberian Peninsula (Mediterranean basin). Clim. Change 63, 337–350.
- Pavlides, S.B., Koukouvelas, I.K., Kokkalas, S., Stamatopoulos, L., Keramydas, D., Tsodoulos, I., 2004. Late Holocene evolution of the East Eliki fault, Gulf of Corinth (Central Greece). Quat. Int. 115–116, 139–154.
- Peltier, W.R., Shennan, I., Drummond, R., Horton, B., 2002. On the postglacial isostatic adjustment of the British Isles and the shallow viscoelastic structure of the Earth. Geophys. J. Int. 148, 443–475.
- Peñalba, M.C., Arnold, M., Guiot, J., Duplessy, J.C., De Beaulieu, J.L., 1997. Termination of the last glaciation in the Iberian Peninsula inferred from the pollen sequence of Quintanar de la Sierra. Quat. Res. 48, 205–214.

- Piñol, J., Terradas, J., Lloret, F., 1998. Climate warming, wildfire hazard, and wildfire occurrence in Coastal Eastern Spain. Clim. Change 38, 345–357.
- Pirazzoli, P.A., 1976. Sea level variations in the northwestern Mediterranean during roman times. Science 194, 519–521.
- Pirazzoli, P.A., 2005. A review of possible eustatic, isostatic and tectonic contributions in eight late-Holocene relative sea-level histories from the Mediterranean area. Quat. Sci. Rev. 24, 1989–2001.
- Pirazzoli, P.A., Laborel, J., Stiros, S.C., 1996. Earthquake clustering in the eastern Mediterranean during historical times. J. Geophys. Res. 101, 6083–6098.
- Piva, A., Asioli, A., Trincardi, F., Schneider, R.R., Vigliotti, L., 2008. Late-Holocene climate variability in the Adriatic Sea (Central Mediterranean). Holocene 18, 153–167.
- Pla, S., Catalan, J., 2005. Chrysophyte cysts from lake sediments reveal the submillennial winter/spring climate variability in the northwestern Mediterranean region throughout the Holocene. Clim. Dyn. 24, 263–278.
- Pollack, H.N., Huang, S., 2000. Climate reconstruction from subsurface temperatures. Annu. Rev. Earth Planet. Sci. 28, 339–365.
- Pons, A., Quézel, P., 1998. A propos de la mise en place du climat méditerranéen. C. R. 'Acad. Sci. Paris 327, 755–760.
- Popa, I., Kern, Z., 2009. Long-term summer temperature reconstruction inferred from treering records from the Eastern Carpathians. Clim. Dyn. 32, 1107–1117.
- Pope, R.J.J., Wilkinson, K.N., 2006. Reconciling the roles of climate and tectonics in Late Quaternary fan development on the Spartan piedmont: new evidence from field mapping, soil analysis and thermoluminescence dating. In: Harvey, A.M., Mather, A.E., Stokes, M. (Eds.), Alluvial Fans, Geomorphology, Sedimentology and Dynamics. Geological Society, Special Publication, London, pp. 133–152.
- Power, M.J., Marlon, J.R., Bartlein, P.J., Harrison, S.P., 2010. Fire history and the global charcoal database: a new tool for hypothesis testing and data exploration. Palaeogeogr. Palaeoclimatol. Palaeoecol. Vol. 291, p. 52–59. (in press).
- Prentice, I.C., Guiot, J., Huntley, B., Jolly, D., Cheddadi, R., 1996. Reconstructing biomes from palaeoecological data: a general method and its application to European pollen data at 0 and 6 ka. Clim. Dyn. 12, 185–194.
- Prieto, M.R., Gallego, D., García-Herrera, R., Calvo, N., 2005. Deriving wind force terms from nautical reports through content analysis. The Spanish and French cases. Clim. Change 73, 37–55.
- Provansal, M., Berger, J.F., Bravard, J.P., Salvador, P.G., Arnaud-Fassetta, G., Bruneton, H., et al., 1999. Le régime du Rhône dans l'Antiquité et au Haut Moyen-Age. Gallia 56, 13–32.
- Quézel, P., Médail, F., 2003. Écologie et biogéographie des forêts du bassin méditerranéen. Elsevier-Lavoisier (Eds.), coll. Environnment, Paris, France, p. 571.
- Rajver, D., Safanda, J., Shen, P.Y., 1998. The climate record inverted from borehole temperatures in Slovenia. Tectonophysics 291, 263–276.
- Ramazzini, B., 1695. Ephemerides barometricae Mutinenses anni MDCXCIV una cum disquisitione causae ascensus ac descensus Mercurii in Torricelliana fistula, juxta diversum aeris statum. A.A. Capponi and H.H. Pontiroli.
- Ramazzini, B., 1718. Ephemerides barometricae ejusdem Bernardini Ramazzini, cum disquisitione causae ascensus ac descensus Mercurii in Torricelliana fistula, et tota controversia quam habuit cum Gunthero Christoph. Schelhamero. J.B. Conzatti, pp. 275–335 (posthumous).

- Rambeau, C., Black, S., 2011. Palaeoenvironments of the southern Levant 5,000 BP to present: linking the geological and archaeological records. In: Mithen, S., Black, E. (Eds.), Water, Life and Civilisation: Climate, Environment and Society in the Jordan Valley. Cambridge University Press, Cambridge, pp. 94–104.
- Reed, J.M., 1998. A diatom-conductivity transfer function for Spanish salt lakes. J. Palaeolimnol. 19, 399–416.
- Rich, S., Manning, S.W., Degryse, P., Vanhaecke, F., Van Lerberghe, K., 2012. Strontium isotopic and tree-ring signatures of *Cedrus brevifolia* on Cyprus. J. Anal. At. Spectrom. doi: 10.1039/C2JA10345A.
- Richter, K., Eckstein, D., Holmes, R.L., 1991. The dendrochronological signal of pine trees (*Pinus* spp.) in Spain. Tree-Ring Bull. 51, 1–13.
- Rimbu, N., Lohmann, G., Felis, T., Pätzold, J., 2001. Arctic Oscillation signature in a Red Sea coral. Geophys. Res. Lett. 28, 2959–2962.
- Rimbu, N., Lohmann, G., Kim, J.H., Arz, H.W., Schneider, R., 2003. Arctic/North Atlantic Oscillation signature in Holocene sea surface temperature trends as obtained from alkenone data. Geophys. Res. Lett. 30, 1280.
- Rimbu, N., Felis, T., Lohmann, G., Pätzold, J., 2006. Winter and summer climate patterns in the European-Middle East during recent centuries as documented in a northern Red Sea coral record. Holocene 16, 321–330.
- Rimi, A., 2000. Evidence of recent warming in the north of Morocco from disturbed geothermal gradients. Geodin. Acta 13, 19–27.
- Risi, C., Bony, S., Vimeux, F., Jouzel, J., 2010. Water stable isotopes in the LMDZ4 general circulation model: model evaluation for present day and past climates and applications to climatic interpretations of tropical isotopic records. J. Geophys. Res. 115, D12118.
- Roberts, N., Reed, J.M., 2009. Mediterranean lakes, wetlands and Holocene environmental change. In: Woodward, J. (Ed.), The Physical Geography of the Mediterranean. Oxford University Press, Oxford, pp. 255–286.
- Roberts, N., Reed, J.M., Leng, M.J., Kuzucuoğlu, C., Fontugne, M., Bertaux, J., et al., 2001. The tempo of Holocene climate change in the Eastern Mediterranean region: new high-resolution crater-lake sediments data from central Turkey. Holocene 11, 721–736.
- Roberts, N., Jones, M.D., Benkaddour, A., Eastwood, W.J., Filippi, M.L., Frogley, M.R., et al., 2008. Stable isotope records of Late Quaternary climate and hydrology from Mediterranean lakes: the ISOMED synthesis. Quat. Sci. Rev. 27, 2426–2441.
- Roberts, N., Moreno, A., Valero-Garcés, B.L., Corella, J.P., Jones, M., Allcock, S., et al., 2012. Palaeolimnological evidence for an east-west climate see-saw in the Mediterranean since AD 900. Global Planet. Change 84–85, 23–34.
- Rodrigo, F.S., Pozo-Vazquez, D., Esteban-Para, M.J., Castro-Diez, Y., 2001. A reconstruction of the winter North Atlantic Oscillation Index back to AD 1501 using documentary data in southern Spain. J. Geophys. Res. 106, 14805–14818.
- Rolland, C., Schueller, F., 1994. Relationships between mountain pine and climate in the French Pyrenees (Font-Romeu) studied using the radiodensitometrical method. Pirineos 144, 55–70.
- Rüggeberg, A., Fietzke, J., Liebetrau, V., Eisenhauer, A., Dullo, W.-C., Freiwald, A., 2008. Stable strontium isotopes (*d88/86Sr*) in cold-water corals—a new proxy for reconstruction of intermediate ocean water temperatures. Earth Planet. Sci. Lett. 269, 569–574.
- Ruiz-Flaño, P., 1988. Dendroclimatic series of *Pinus uncinata* R. in the Central Pyrenees and in the Iberian System. A comparative study. Pirineos 132, 49–64.

- Rull, V., Gonzalez-Samperiz, P., Corella, J.P., Morellón, M., Giralt, S., 2011. Vegetation changes in the southern Pyrenean flank during the last millennium in relation to climate and human activities: the Montcortès lacustrine record. J. Palaeolimnol. 46, 387–404.
- Sabatier, P., Dezileau, L., Condomines, M., Briqueu, L., Colin, C., Bouchette, F., et al., 2008. Reconstruction of palaeostorm events in a coastal lagoon (Hérault, South of France). Mar. Geol. 251, 224–232.
- Sabatier, P., Dezileau, L., Colin, C., Briqueu, L., Bouchette, F., Martinez, P., et al., 2012. 7000 years of paleostorm activity in the NW Mediterranean Sea in response to Holocene climate events. Quat. Res. 77, 1–11.
- Sadori, L., 2007. Postglacial pollen records of Southern Europe. In: Elias, S.A. (Ed.), Encyclopedia of Quaternary Sciences. Elsevier, London, UK, pp. 2763–2773.
- Sadori, L., Giraudi, C., Petitti, P., Ramrath, A., 2004. Human impact at Lago di Mezzano (central Italy) during the Bronze Age: a multidisciplinary approach. Quat. Int. 113, 5–17.
- Safanda, J., Rajver, D., Correia, A., Dedecek, P., 2007. Repeated temperature logs from Czech, Slovenian and Portuguese climate observatories. Clim. Past 3, 453–462.
- Sallares, R., 1991. The Ecology of the Ancient Greek World. Duckworth, London.
- Salvador, P.G., Vérot-Bourrély, A., Bravard, J.-P., Franc, O., Macé, S., 2002. Les crues du Rhône à l'époque gallo-romaine dans la région lyonnaise. In: Bravard, J.P., Magny, M. (Eds.), Histoire des Rivières et des lacs de Lascaux à nos Jours. Errance, Paris, pp. 215–221.
- Sancho, C., Peña, J.L., Muñoz, A., Benito, G., McDonald, E., Rhodes, E.J., et al., 2008. Holocene ne alluvial morphopedosedimentary record and environmental changes in the Bardenas Reales Natural Park (NE Spain). Catena 73, 225–238.
- Schilman, B., Bar-Matthews, M., Almogilabin, A., Luz, B., 2001. Global climate instability reflected by Eastern Mediterranean marine records during the late Holocene. Palaeogeogr. Palaeoclimatol. Palaeoecol. 176, 157–176.
- van der Schrier, G., Barkmeijer, J., 2005. Bjerknes' hypothesis on the coldness during 1790–1820 AD revisited. Clim. Dyn. 25, 537–553.
- van der Schrier, G., Barkmeijer, J., 2007. North American 1818–1824 drought and 1825–1840 pluvial and their possible relation to the atmospheric circulation. J. Geophys. Res. Atmos. 112, D13102.
- van der Schrier, G., Drijfhout, S.S., Hazeleger, W., Noulin, L., 2007. Increasing the Atlantic subtropical jet cools the circum-North Atlantic. Meteorol. Z. 16, 675–684.
- Schulte, L., 2002. Climatic and human influence on river systems and glacier fluctuations in southeast Spain since the Last Glacial Maximum. Quat. Int. 93–94, 85–100.
- Schwab, M.J., Neumann, F., Litt, T., Negendank, J., Stein, M., 2004. Holocene palaeoecology of the Golan Heights (Near East): investigation of lacustrine sediments from Birket Ram crater lake. Quat. Sci. Rev. 16, 1723–1732.
- Schweingruber, F.H., 1985. Dendro-ecological zones in the coniferous forest of Europe. Dendrochronologia 3, 67–75.
- Seim, A., Treydte, K., Büntgen, U., Esper, J., Fonti, P., Haska, H., et al., 2010. Exploring the potential of *Pinus heldreichii* CHRIST for long-term climate reconstruction in Albania. TRACE 8, 75–82.
- Serre, F., 1978. The dendroclimatological value of the European larch (*Larix decidua* Mill.) in the French Maritime Alps. Tree-Ring Bull. 38, 25–34.
- Serre-Bachet, F., Guiot, J., Tessier, L., 1992. Dendroclimatic evidence from southwestern Europe and northwestern Africa. In: Bradley, R.S., Jones, P.D. (Eds.), Climate Since, AD 1500. Routledge, London, pp. 349–365.

- Shaw, B., Ambraseys, N.N., England, P.C., Floyd, M.A., Gorman, G.J., Higham, T.F.G., et al., 2008. Eastern Mediterranean tectonics and tsunami hazard inferred from the AD 365 earthquake. Nat. Geosci. 1, 268–276.
- Sheffer, N.A., Rico, M., Enzel, Y., Benito, G., Grodek, T., 2008. The palaeoflood record of the Gardon river, France: a comparison with the extreme 2002 flood event. Geomorphology 98, 71–83.
- Sicre, M.-A., Ternois, Y., Miquel, J.-C., Marty, J-C, 1999. Alkenones in the Mediterranean sea: interannual variability and vertical transfer. Geophys. Res. Lett. 26, 1735–1738.
- Silenzi, S., Antonioli, F., Chemello, R., 2004. A new marker for sea surface temperature trend during the last centuries in temperate areas: vermetid reef. Global Planet. Change 40, 105–114.
- Silenzi, S., Bard, E., Montagna, P., Antonioli, F., 2005. Isotopic and elemental records in a non-tropical coral (*Cladocora caespitosa*): discovery of a new high-resolution climate archive for the Mediterranean Sea. Global Planet. Change 49, 94–120.
- Silenzi, S., Calvo, M., Chemello, R., Devoti, S., Fallon, S., McCulloch, M., et al., 2009. Sea level rise in the Mediterranean Sea: high resolution constraints from vermetid reefs. Goldschmidt 2009, Davos, Switzerland, June 21–26. Geochim. Cosmochim. Acta 25 (A1222), 1888–1947.
- Sisma-Ventura, G., Guzner, B., Yam, R., Fine, M., Shemesh, A., 2009. The reef builder gastropod *Dendropoma petraeum*—a proxy of short and long term climatic events in the Eastern Mediterranean. Geochim. Cosmochim. Acta 73, 4376–4381.
- Sivan, D., Lambeck, K., Toueg, R., Raban, A., Porath, Y., Shirman, B., 2004. Ancient coastal wells of Caesarea Maritima, Israel, an indicator for relative sea level changes during the last 2000 years. Earth Planet. Sci. Lett. 222, 315–330.
- Stathakopoulos, D.C., 2000. The Justinianic Plague revisited. Byzantine Mod. Greek Stud. 24, 256–276.
- Stathakopoulos, D.C., 2004. Famine and Pestilence in the Late Roman and Early Byzantine Empire: A Systematic Survey of Subsistence Crises and Epidemics. Ashgate Publishing, Aldershot.
- Steinhilber, F., Beer, J., Frohlich, C., 2009. Total solar irradiance during the Holocene. Geophys. Res. Lett. 36, L19704.
- Stevens, M.B., González-Rouco, J.F., Beltrami, H., 2008. North American climate of the last millennium: underground temperatures and model comparison. J. Geophys. Res. 113, F01008. doi: 10.1029/2006JF000705.
- Stevenson, A.C., Harrison, R.J., 1992. Ancient forests in Spain: a model for land-use and dry forest management in south-west Spain from 4000 BC to 1900 AD. Proc. Prehist. Soc. 58, 227–247.
- Stocchi, P., Spada, G., 2007. Glacio and hydro-isostasy in the Mediterranean Sea: Clark's zones and role of remote ice sheets. Ann. Geophys. 50, 741–761.
- von Storch, H., Cubach, U., Gonzalez-Rouco, J.F., Jones, J.M., Voss, R., Widmann, M., et al., 2000. Combining palaeoclimatic evidence and GCMs by means of data assimilation through upscaling and nudging (DATUN). Proceedings of 11th Symposium on Global Change Studies, 1–4, January 9–14, AMS.
- Tardif, J., Camarero, J.J., Ribas, M., Gutiérrez, E., 2003. Spatiotemporal variability in tree growth in the Central Pyrenees: climatic and site influences. Ecol. Monogr. 73, 241–257.
- Taricco, C., Ghil, M., Alessio, S., Vivaldo, G., 2009. Two millennia of climate variability in the Central Mediterranean. Clim. Past 5, 171–181.

- Teleles, I.G., 2004. Meteorologika Phainomena kai klima sto Byzantio. Athenai Akademia Athenon, Athens.
- Ternois, Y., Sicre, M.-A, Boireau, A., Marty, J-C, Miquel, J.C., 1996. Production pattern of alkenones in the Mediterranean Sea. Geophys. Res. Lett. 23, 3171–3174.
- Terral, J.F., Mengual, X., 1999. Reconstruction of Holocene climate in southern France and eastern Spain using quantitative anatomy of olive wood and archaeological charcoal. Palaeogeogr. Palaeoclimatol. Palaeoecol. 153, 71–92.
- Tett, S.F.B, Betts, R., Crowley, T.J., Gregory, J., Johns, T.C., Jones, A., et al., 2007. The impact of natural and anthropogenic forcings on climate and hydrology since 1550. Clim. Dyn. 28, 3–34.
- Thornes, J., López-Bermúdez, F., Woodward, J., 2009. Hydrology, river regimes and sediment yield. In: Woodward, J. (Ed.), The Physical Geography of the Mediterranean. Oxford University Press, Oxford, pp. 229–253.
- Thorndycraft, V.R., Benito, G., 2006. Late Holocene fluvial chronology of Spain: the role of climatic variability and human impact. Catena 66, 34–41.
- Tingley, M.P., Huybers, P., 2010a. A Bayesian algorithm for reconstructing climate anomalies in space and time. Part I: Development and applications to paleoclimate reconstruction problems. J. Clim. 23, 2759–2781.
- Tingley, M.P., Huybers, P., 2010b. A Bayesian algorithm for reconstructing climate anomalies in space and time. Part II: Comparison with the regularized expectation—maximization algorithm. J. Clim. 23, 2782–2800.
- Till, C., Guiot, J., 1990. Reconstruction of precipitation in Morocco since 1100 AD based on *Cedrus atlantique* tree-ring width. Quat. Res. 33, 337–351.
- Tinner, W., Hubschmid, P., Wehrli, M., Ammann, B., Conedera, M., 1999. Long-term forest fire ecology and dynamics in southern Switzerland. J. Ecol. 87, 273–289.
- Tinner, W., Lotter, A.F., Ammann, B., Conedera, M., Hubschmid, P., van Leeuwen, J.F.N., et al., 2003. Climatic change and contemporaneous land-use phases north and south of the Alps 2300 BC to 800 AD. Quat. Sci. Rev. 22, 1447–1460.
- Tinner, W., Conedera, M., Ammann, B., Lotter, A.F., 2005. Fire ecology north and south of the Alps since the last ice age. Holocene 15, 1214–1226.
- Tinner, W., van Leeuwen, J.F.N., Colombaroli, D., Vescovi, E., van der Knaap, W.O., Henne, P.D., et al., 2009. Holocene environmental and climatic changes at Gorgo Basso, a coastal lake in southern Sicily, Italy. Quat. Sci. Rev. 28, 1498–1510.
- Toker, E., Sivan, D., Stern, E., Shirman, B., Tsimplis, M., Spada, G., 2012. Evidence for centennial scale sea level variability during the Medieval Climate Optimum (Crusader Period) in Israel, eastern Mediterranean. Earth Planet. Sci. Lett. 315–316, 51–61.
- Toreti, A., 2010. Extreme Events in the Mediterranean: Analysis and Dynamics. Ph.D. Thesis. University of Bern, Switzerland, p. 139.
- Touchan, R., Meko, D.M., Hughes, M.K., 1999. A 396-year reconstruction of precipitation in Southern Jordan. J. Am. Water Res. Assoc. 35, 45–55.
- Touchan, R., Garfin, G.M., Meko, D.M., Funkhouser, G., Erkan, N., Hughes, M.K., et al., 2003. Preliminary reconstructions of spring precipitation in southwestern Turkey from tree-ring width. Int. J. Climatol. 23, 157–171.
- Touchan, R., Xoplaki, E., Funkhouser, G., Luterbacher, J., Hughes, M.K., Erkan, N., et al., 2005. Reconstructions of spring/summer precipitation for the Eastern Mediterranean from treering widths and its connection to large-scale atmospheric circulation. Clim. Dyn. 25, 75–98.
- Touchan, R., Akkemik, Ü., Hughes, M.K., Erkan, N., 2007. May–June precipitation reconstruction of southwestern Anatolia, Turkey during the last 900 years from tree rings. Quat. Res. 68, 196–202.

- Touchan, R., Anchukaitis, K.J., Meko, D.M., Attalah, S., Baisan, C., Aloui, A., 2008. Long term context for recent drought in northwestern Africa. Geophys. Res. Lett. 35, L13705.
- Touchan, R., Anchukaitis, K.J., Meko, D.M., Sabir, M., Attalah, S., Aloui, A., 2010. Spatiotemporal drought variability in northwestern Africa over the last nine centuries. Clim. Dyn. 37, 237–252. doi: 10.1007/s00382-010-0804-4.
- Treydte, K., Frank, D., Esper, L., Andreu, L., Bednarz, Z., Berninger, F., et al., 2007. Signal strength and climate calibration of a European tree-ring isotope network. Geophys. Res. Lett. 34, L24303.
- Trotter, J., Montagna, P., Rodolfo-Metalpa, R., McCulloch, M., Silenzi, S., Reynaud, S., et al., 2010. Quantifying the pH "vital effect" in the temperate shallow-water coral *Cladocora caespitosa*: validation of the boron seawater pH proxy. Euro International Society for Reef Studies Symposium, 13–17 December, 2010, Wageningen, The Netherlands.
- Trotter, J., Montagna, P., McCulloch, M., Silenzi, S., Reynaud, S., Mortimer, G., et al., 2011. Quantifying the pH "vital effect" in the temperate zooxanthellate coral *Cladocora caespitosa*: validation of the boron seawater pH proxy. Earth Plan. Sci. Lett. 303, 163–173.
- Trouet, V., Esper, J., Graham, N.E., Baker, A., Scourse, J.D., Frank, D.C., 2009. Persistent positive North Atlantic Oscillation mode dominated the Medieval Climate Anomaly. Science 324, 78–80.
- Tuccimei, P., Soligo, M., Ginés, J., Ginés, A., Fornós, J., Kramers, J., et al., 2010. Constraining Holocene sea levels using U-Th ages of phreatic overgrowths on speleothems from coastal caves in Mallorca (Western Mediterranean). Earth Surf. Process. Landforms 35, 782–790.
- Turner, R., Roberts, N., Jones, M.D., 2008. Climatic pacing of Mediterranean fire histories from lake sedimentary microcharcoal. Global Planet. Change 63, 317–324.
- Tzedakis, P.C., 2007. Seven ambiguities in the Mediterranean palaeoenvironmental narrative. Quat. Sci. Rev. 26, 2042–2066.
- Vannière, B., Colombaroli, D., Chapron, E., Leroux, A., Tinner, W., Magny, M., 2008. Climate versus human-driven fire regimes in Mediterranean landscapes: the Holocene record of Lago dell'Accesa (Tuscany, Italy). Quat. Sci. Rev. 27, 1181–1196.
- Vannière, B., Colombaroli, D., Roberts, N., 2010. A fire paradox in ecosystems around the Mediterranean. PAGES News 18, 63–65.
- Vannière, B., Power, M.J., Roberts, N., Tinner, W., Carrión, J., Magny, M., et al., 2011. Circum-Mediterranean fire activity and climate changes during the mid Holocene environmental transition (8500–2500 cal yr BP). Holocene 21, 53–73.
- Verheyden, S., Nader, F.H., Cheng, H.J., Edwards, L.R., Swennen, R., 2008. Palaeoclimate reconstruction in the Levant region from the geochemistry of a Holocene stalagmite from the Jeita cave, Lebanon. Quat. Res. 70, 368–381.
- Versteegh, G.J.M., de Leeuw, J.W., Taricco, C., Romero, A., 2007. Temperature and productivity influences on U37K' and their possible relation to solar forcing of the Mediterranean winter. Geochem. Geophys. Geosyst. 8, Q09005.
- Vescovi, E., Ammann, B., Ravazzi, C., Tinner, W., 2010. A new Late-glacial and Holocene record of vegetation and fire history from Lago del Greppo, northern Apennines, Italy. Veg. Hist. Archaeobot. 19, 219–233.
- Vita-Finzi, C., 1969. The Mediterranean Valleys. Cambridge University Press, Cambridge, p. 140.Vött, A., 2007. Relative sea level changes and regional tectonic evolution of seven coastal areas in NW Greece since the mid Holocene. Quat. Sci. Rev. 26, 894–919.
- Vogt, S., Glaser, R., Luterbacher, J., Riemann, D., Al Dyab, G., Schoenbein, J., et al., 2011. Assessing the Medieval Climate Anomaly in the Middle East: the potential of Arabic documentary sources. PAGES News 19, 28–29.

- Weber, S.L., Crowley, T.J., van der Schrier, G., 2004. Solar irradiance forcing of centennial climate variability during the Holocene. Clim. Dyn. 22, 539–553.
- Wei, G., Mc Culloch, M., Mortimer, G., Deng, W., Xie, L., 2009. Evidence for ocean acidification in the great barrier reef of Australia. Geochim. Cosmochim. Acta 73, 2332–2346.
- Wheeler, D., Garcia-Herrera, R., 2008. Ship's logbooks in climatological research: reflections and prospects. Ann. N. Y. Acad. Sci. 1146, 1–15.
- Wheeler, D., García-Herrera, R., Wilkinson, C.W., Ward, C., 2010. Atmospheric circulation and storminess derived from Royal Navy logbooks: 1685 to 1750. Clim. Change 101, 257–280.
- White, S., 2011. The Climate of Rebellion in the Early Modern Ottoman Empire Studies in Environment and History. Cambridge University Press, 376 pp.
- Wick, L., Lemcke, G., Sturm, M., 2003. Evidence of Lateglacial and Holocene climatic change and human impact in eastern Anatolia: high-resolution pollen, charcoal, isotopic and geochemical records from the laminated sediments of Lake Van, Turkey. Holocene 13, 665–675.
- Widmann, M., Goosse, H., van der Schrier, G., Schnur, R., Barkmeijer, J., 2010. Using data assimilation to study extratropical Northern Hemisphere climate over the last millennium. Clim. Past 6, 627–644.
- Wiegand, T., Camarero, J.J., Rüger, N., Gutiérrez, E., 2006. Abrupt population changes in treeline ecotones along smooth gradients. J. Ecol. 94, 880–892.
- Woodbridge, J., Roberts, N., 2011. Late Holocene climate of the Eastern Mediterranean inferred from diatom analysis of annually-laminated lake sediments. Quat. Sci. Rev. 30, 3381–3392. doi: 10.1016/j.quascirev.2011.08.013.
- Woodruff, J.D., Donnelly, J.P., Emanuel, K., Lane, P., 2008. Assessing sedimentary records of palaeohurricane activity using modeled hurricane climatology. Geochem. Geophys. Geosyst. 9, Q09V10. doi: 10.1029/2008GC002043.
- Woodruff, S.D., Worley, S.J., Lubker, S.J., Ji, Z., Freeman, J.E., Berry, D.I., et al., 2011. ICOADS Release 2.5: extensions and enhancements to the surface marine meteorological archive. Int. J. Climatol. 31, 951–967.
- Wu, H., Guiot, J., Brewer, S., Guo, Z., 2007. Climatic changes in Eurasia and Africa at the last glacial maximum and mid-Holocene: reconstruction from pollen data using inverse vegetation modelling. Clim. Dyn. 29, 211–229.
- Xoplaki, E., 2002. Mediterranean Climate Variability. Ph.D. Thesis. University of Bern, Switzerland, p. 211, http://sinus.unibe.ch/klimet/docs/phd_xoplaki.pdf, accessed 31 May 2011.
- Xoplaki, E., González-Rouco, F., Luterbacher, J., Wanner, H., 2004. Wet season Mediterranean precipitation variability: influence of large-scale dynamics and trends. Clim. Dyn. 23, 63–78.
- Yavuz, V., Akçar, N., Schlüchter, C., 2007. The frozen bosphorus and its palaeoclimatic implications based on a summary of the historical data. In: Yanko-Hombach, V., Gilbert, A.S., Panin, N., Dolukhanov, P.M. (Eds.), The Black Sea Flood Question: Changes in Coastline, Climate, and Human Settlement. Springer, Dordrecht, The Netherlands, pp. 633–649.
- Zacharias, N., Bassiakos, Y., Hayden, B., Theodorakopoulou, K., Michael, C.T., 2009. Luminescence dating of deltaic deposits from Eastern Crete, Greece: Geoarchaeological implications. Geomorphology 109, 46–53.
- Zanchetta, G., van Welden, A., Baneschi, I., Drysdale, R., Sadori, L., Roberts, N., et al., 2012. Multiproxy record for the last 4500 years from Lake Shkodra (Albania/Montenegro). J. Quat. Sci. in review.

- Zielhofer, C., Faust, D., 2008. Mid- and Late Holocene fluvial chronology of Tunisia. Quat. Sci. Rev. 27, 580–588.
- Zhang, P.Z., Cheng, H., Edwards, R.L., Chen, F.H., Wang, Y.J., Yang, X.L., et al., 2008. A test of climate, sun, and culture relationships from an 1810-year Chinese cave record. Science 322, 940–942.
- Zorita, E., González-Rouco, F., von Storch, H., Montavez, J.P., Valero, F., 2005. Natural and anthropogenic modes of surface temperature variations in the last thousand years. Geophys. Res. Lett. 32, L08707.

Web References

ACRE initiative (www.met-acre.org).

International Tree-Ring Databank (ITRDB; http://www.ncdc.noaa.gov/palaeo/treering.html).

Regional 2k Network (http://www.pages-igbp.org/workinggroups/2k-network). Source of climate diagrams: (www.klimadiagramme.com).